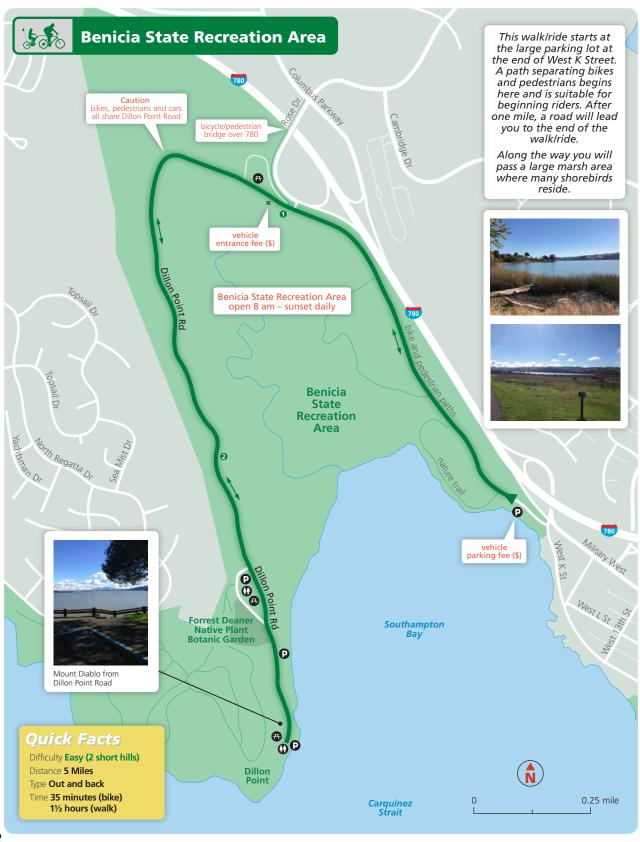


TEN GREAT BIKE RIDES AND WALKS IN BENICIA







Dillon Point Walk/Ride (Benicia State Recreation Area) vehicle entrance Fee (\$) North Regatta D **Benicia** Neptunes C₁ **State** Recreation Area Spyglass parkway Benicia State Recreation Area open 8 am - sunset daily trailhead 0 0 SouthegataDr 0 Southampton **Forrest** Bay Deaner trail not suitable **Native Plant** for standard road bikes San Francisco Bay Trail **Botanic Garden** and Bay Area Ridge Trail continue to Glen Cove 500 Feet **Quick Facts** Difficulty Moderate Distance 1.5 miles Type **Loop** Time 30 minutes 00 This walk/ride starts at the picnic area just before the Forrest Deaner Native Plant Botanic Garden. Park at the north end of the parking lot and look for a dirt path up **Dillon Point** the hill. This walk is part of the San Francisco Bay Trail and Bay Area Ridge Trail. When you reach the first fork bear left. As you ascend the hill, you will reach an overlook of the Carquinez Strait. Continue on the trail and you **Carquinez Strait** will return to the starting point. This trail is suitable for Looking west to the Carquinez and mountain and hybrid bikes. Zampa Bridges Looking east to Mount Diablo



1st St to Arneson Park:

1.2 miles Roundtrip To Ninth Street Park: 2.8 miles Roundtrip

Type Out and back

30 minutes to Arneson Park and back 45 minutes to Ninth Street Park and back

0

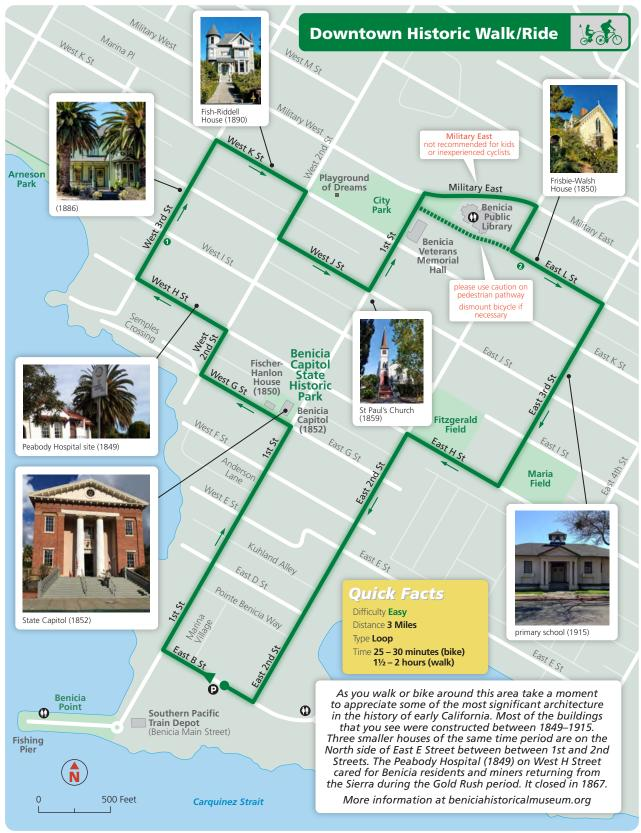
Fishing Pier ന

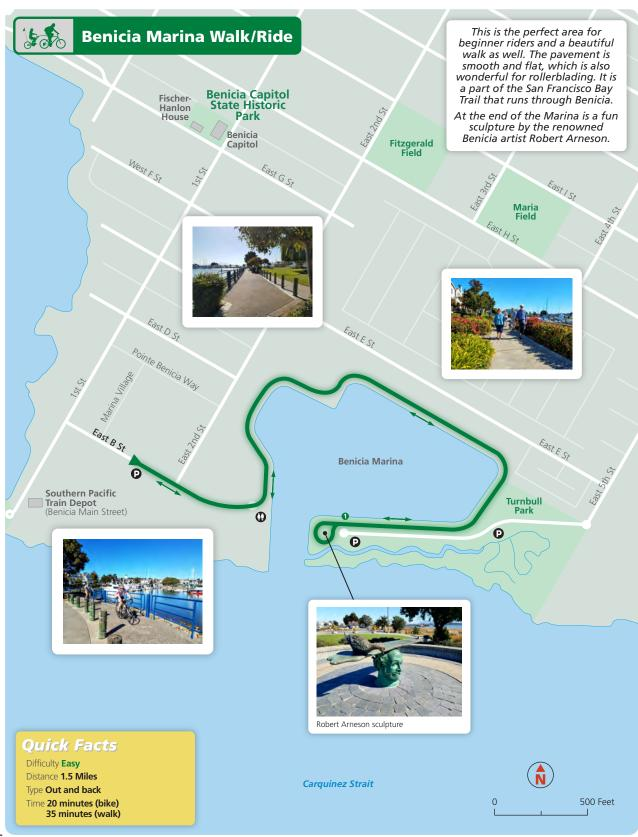
Benicia 1,000 Feet **Point**

East B St Southern Pacific Train Depot

(Benicia Main Street)

0





Historic Arsenal Walk/Ride



The Benicia Arsenal contains some of the most impressive 19th century military architecture in the United States. Many buildings were constructed with sandstone bricks and had impressive trim. A few of these buildings can be found lower down the hill on Tyler Street. The Clock Tower was the first structure on the highest hill in the arsenal. It was followed by the Commanding Officer's House in 1860 and then the Lieutenant's House (now the Jefferson Street Mansion), Duplex Officer's Quarters, and Officer's homes also on Jefferson Street. Modifications on most of these buildings have been made over time, however, they represent the character of the Arsenal and its importance in Benicia's history.

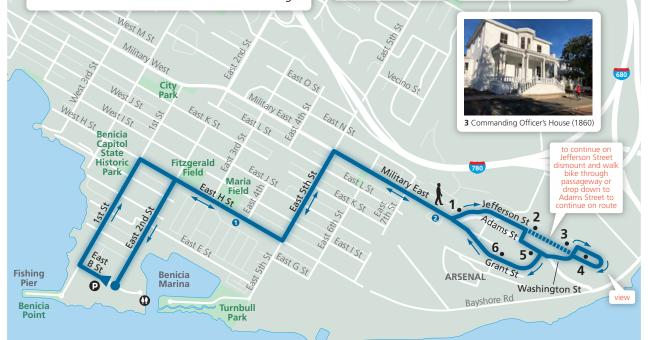
More information at beniciahistoricalmuseum.org



1 Officer's Home (early 1900's)



2 Jefferson Street Mansion (Lieutenant's House)(1863)



Arsenal Walk

An enjoyable walk through Benicia Arsenal can be had by parking along Military East, walking up Jefferson Street, then on to the Benicia Clock Tower, and then returning via Grant Street to the start.

Quick Facts

Difficulty Moderate
Distance 4.5 Miles
Type Loop
Time 35 minutes



4 Clock Tower (1859)



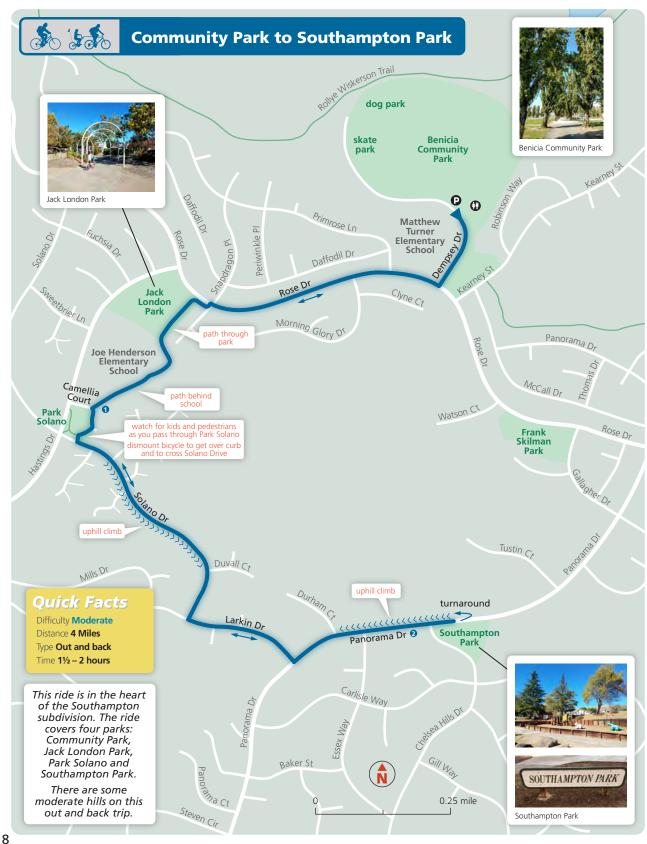
5 Guard House (1872)

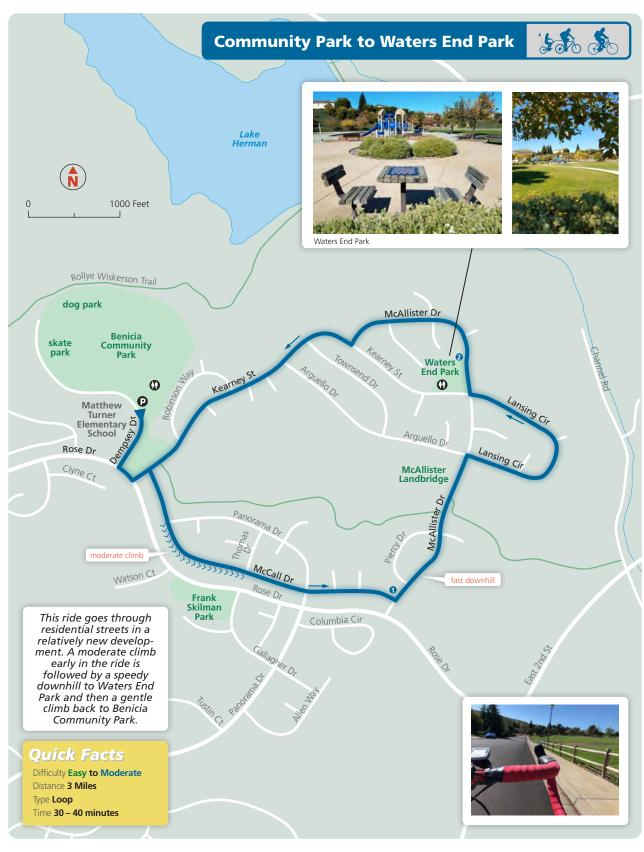


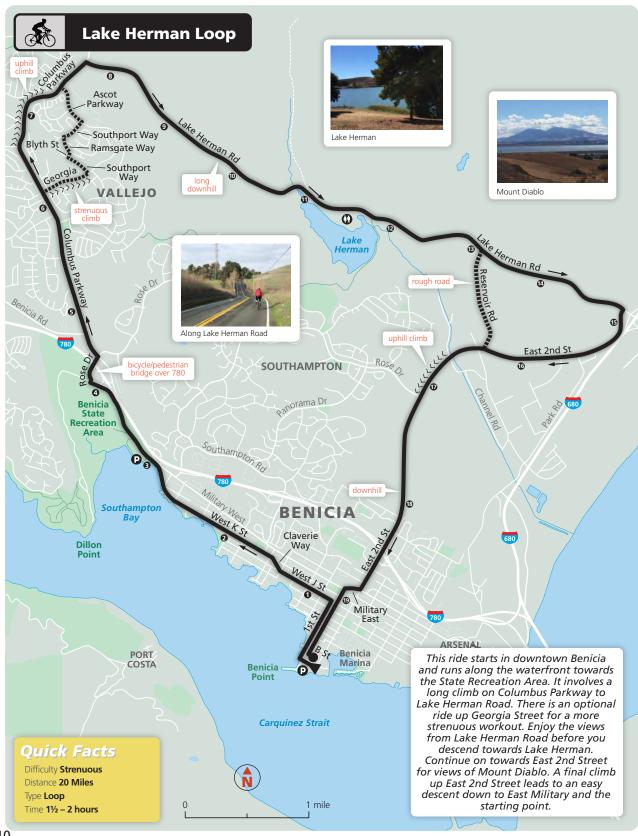
6 Bachelor's Quarters (1872)

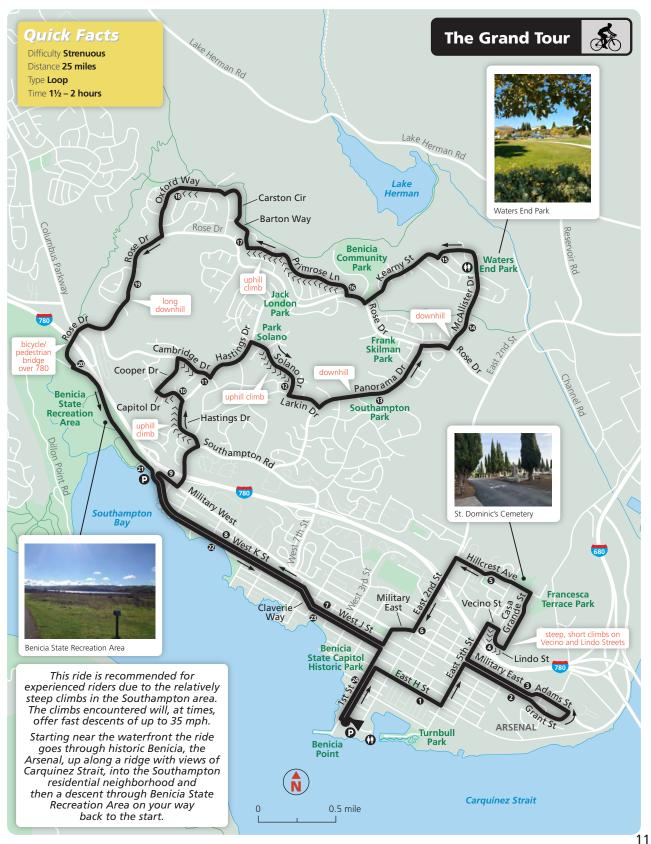


Carquinez Strait









Please Be Bike Safe...

Be Smart



Wear a helmet at all times

Be Predictable



Use hand signals and obey traffic rules so motorists can predict your movements



Ride with the direction of traffic

Be Equipped



Use lights at night or when visibility is poor



Use a bell or call out to communicate with those around you



Use a U-lock to lock your frame and at least one wheel to a bike rack or immovable object

Be Alert



Watch other users on pathways including dogs, small children, and joggers



Watch for cars entering the street and drivers opening car doors



For Emergencies Call 911



City of Benicia www.ci.benicia.ca.us



Benicia Main Street www.beniciamainstreet.org



VisitBenicia.org



www.sta.ca.gov

This guide was produced by Bicycle Benicia with a grant from the Benicia Community Sustainability Commission.

Funding for this guide is from the Valero/Good Neighbor Steering Committee Settlement.