

A 500-Mile Trail Around the Bav

The San Francisco Bay Trail

500 Miles ~ 47 Cities ~ 9 Counties ~ 1 Trail

Highway 37 Policy Committee Presentation November 2, 2017



Bay Trail Vision

A 500-mile continuous walking and bicycling trail around the shoreline of San Francisco Bay, connecting 9 counties and 47 cities, and crossing 7 toll bridges

- 354 miles (70%) complete
- 4½ toll bridges
- public access to the bay
- Bike/ped separated path
- healthy communities, environmental stewardship/education
- commute alternative, active transportation, links to transit





A 500-Mile

Trail Around the Bay BayTrail

FRANCISCO BAY TRAIL

> A 500-Mile Trail Around the Bay



Bay Trail Board of Directors and staff, 2016

Regional Vision, Local Implementation

- responsibility of cities/ counties/state/federal/special districts to plan and build trail
- Bay Trail staff role: technical assistance, promotion, advocate for gap closures, seek funding, administer grant contracts

San Francisco Bay Trail Project

- non-profit, 501(c)(3)
- administered by ABAG, staffed by 3.5 ABAG employees
- Bay Trail Board of Directors with broad representation
- administrative costs funded
 through Metropolitan
 Transportation Commission
 (MTC) regional bridge toll funds



METROPOLITAN TRANSPORTATION

COMMISSION



A 500-Mile Trail Around the Bay

Key Mission and Goals of the Bay Trail:

- A continuous Class I Multi-use Path for cyclists & pedestrians, fully separated from traffic
- Located adjacent to the shoreline
- A safe and inviting recreation and alternative commute corridor
- Compatible with wildlife and sensitive habitats





Bay Trail

In the 21 mile SR 37 corridor, 15 miles of Bay Trail gaps, 13.5 miles existing.



A 500-Mile Trail Around the Bay

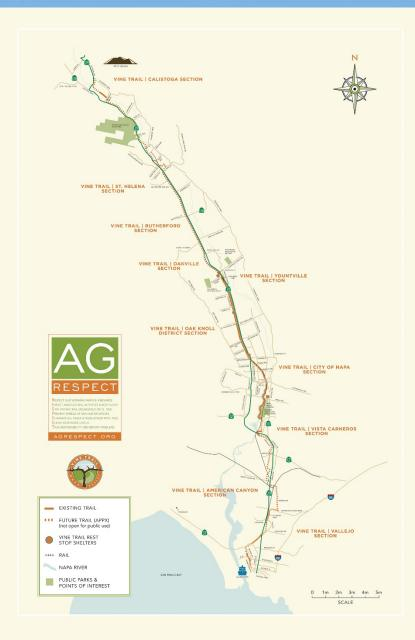
Key Considerations for the Bay Trail in the Highway 37 Corridor:

- Safety—all options need full barrier protection and adequate buffer distance for bicycles and pedestrians
- Connections to existing Bay Trail and other open space assets in the corridor are maintained
- That a complete, continuous, and **free** multi-use pathway is a baseline element of all alternatives and moves through planning, environmental review, design, permitting and construction in tandem.



A 500-Mile Trail Around the Bay Z P P A V A V

Highway 37 connects directly to another regional trail in Solano and Napa Counties—The **Napa Valley Vine** Trail—a 47-mile fully separated pathway from the Vallejo Ferry to Calistoga.





...And on the Marin side, to the proposed SMART path running 70 miles from Larkspur to Cloverdale.

THE SAN RANCISCO BAY TRAIL

Bay Trail

A 500-Mile Trail Around the Bay

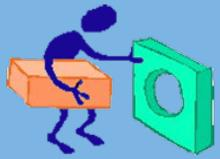
Hwy 37 presents challenges and opportunities for the Bay Trail on all fronts:



THE SAN FRANCISCO BAY TRAIL

A 500-Mile Trail Around the Bay

- Meshing with a transportation facility
- Adapting to sea level rise
- Compatibility with Habitat Restoration
- Designing a safe an inviting trail in the context of all of the above



When planned and designed holistically, wetland restoration projects around the region are golden opportunities to implement the Bay Trail...



THE SAN FRANCISCO BAY TRAIL

A 500-Mile Trail Around the Bay



2.5 miles of new trail at Sears Point Restoration, connecting to2.5 miles of trail at Sonoma Baylands Restoration.



A 500-Mile Trail Around the Bay



Napa Plant Site Wetland Restoration—American Canyon hosts 5 miles of Bay Trail



Hamilton Wetlands—3.5 miles of Bay Trail

BayTrail

5

When planned and designed holistically, safe and inviting trails can be seamlessly incorporated into transportation infrastructure projects...



THE SAN FRANCISCO BAY TRAIL

A 500-Mile Trail Around the Bay



Bike/ped path on the Carquinez Bridge

Transportation Facilities: The Bay Bridge Trail



15' wide multi-use path striped with 5' for peds, 5' each direction for bicycles. The breakdown lane separating traffic from the pathway barrier serves as an important buffer from noise, pollution, etc.



THE SAN FRANCISCO BAY TRAIL

A 500-Mile Trail Around the Bay

SR 37 is an opportunity for both.






Integrated environmental, highway, bicycle, and pedestrian infrastructure with ground-level opportunities for engagement.



A 500-Mile Trail Around the Bay



Bay Trail

FRANCISCO BAY TRAIL

A 500-Mile Trail Around the Bay



Laura Thompson Bay Trail Project Manager 415.820.7935 Ithompson@bayareametro.gov

Maureen Gaffney Bay Trail Planner 415.820.7909 mgaffney@bayareametro.gov Lee Huo Bay Trail Planner 415.820.7915 Ihuo@bayareametro.gov

Ben Botkin Water Trail/Bay Trail Planner 415.820.7936 bbotkin@bayareametro.gov