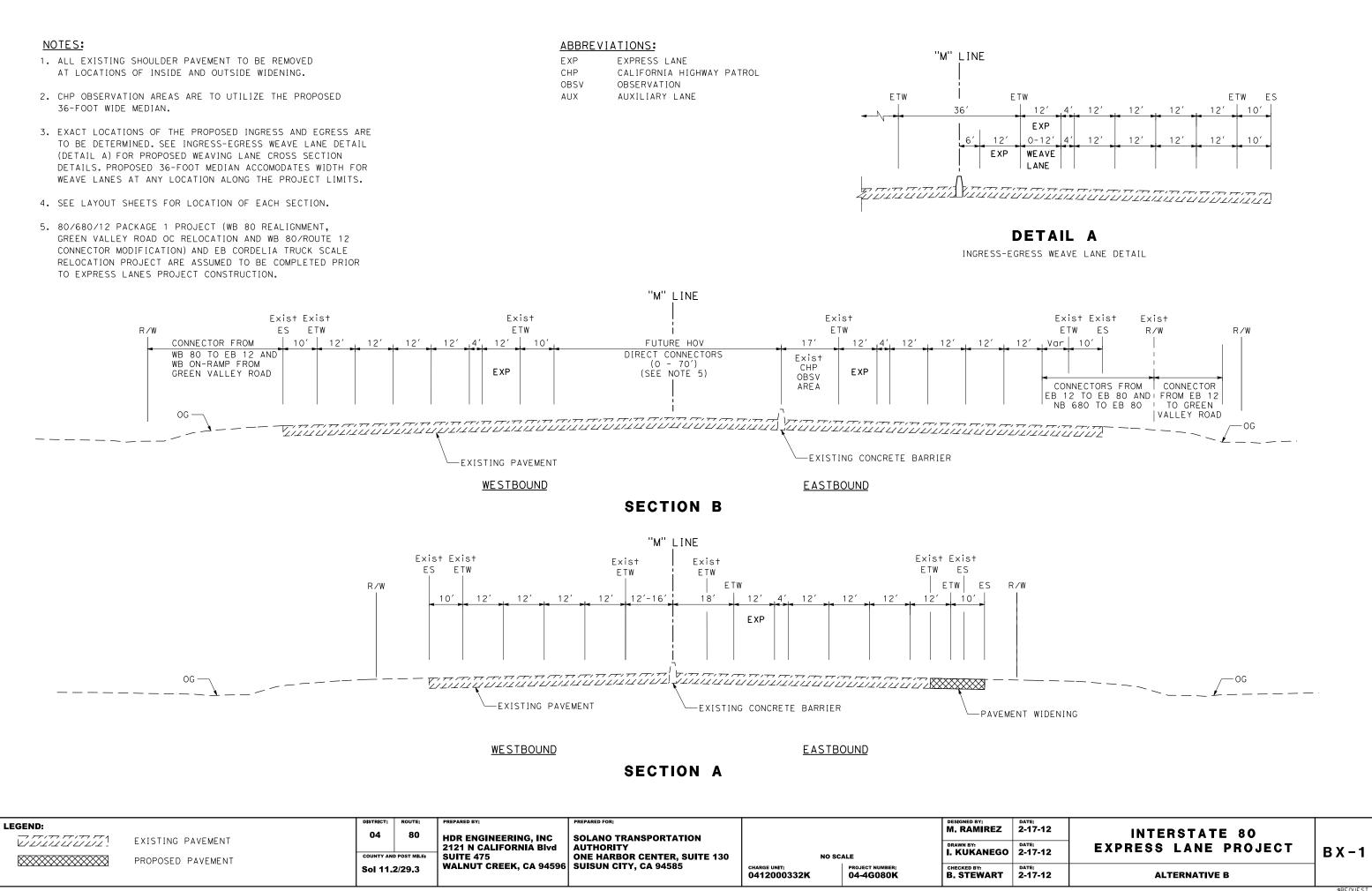
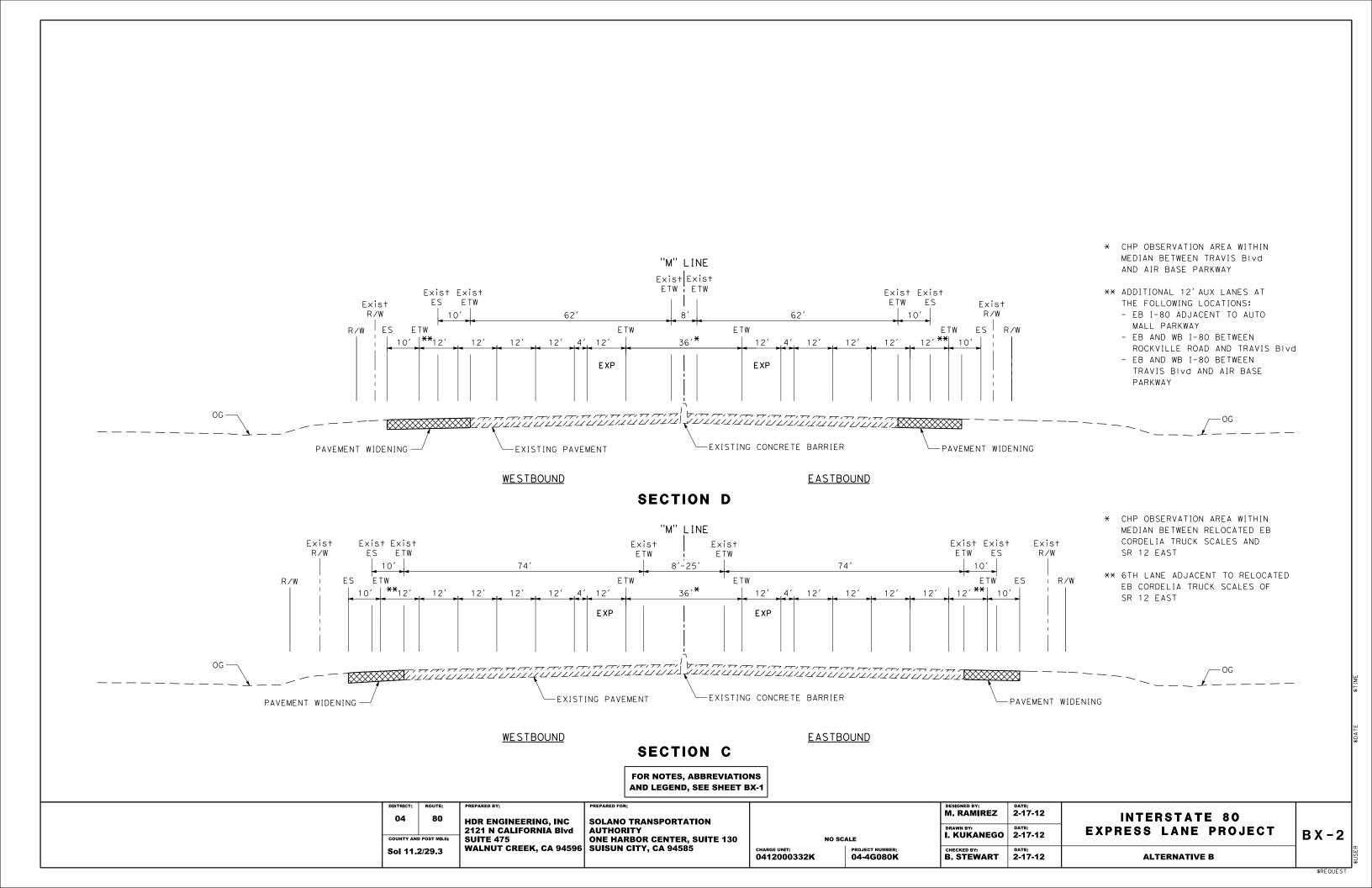
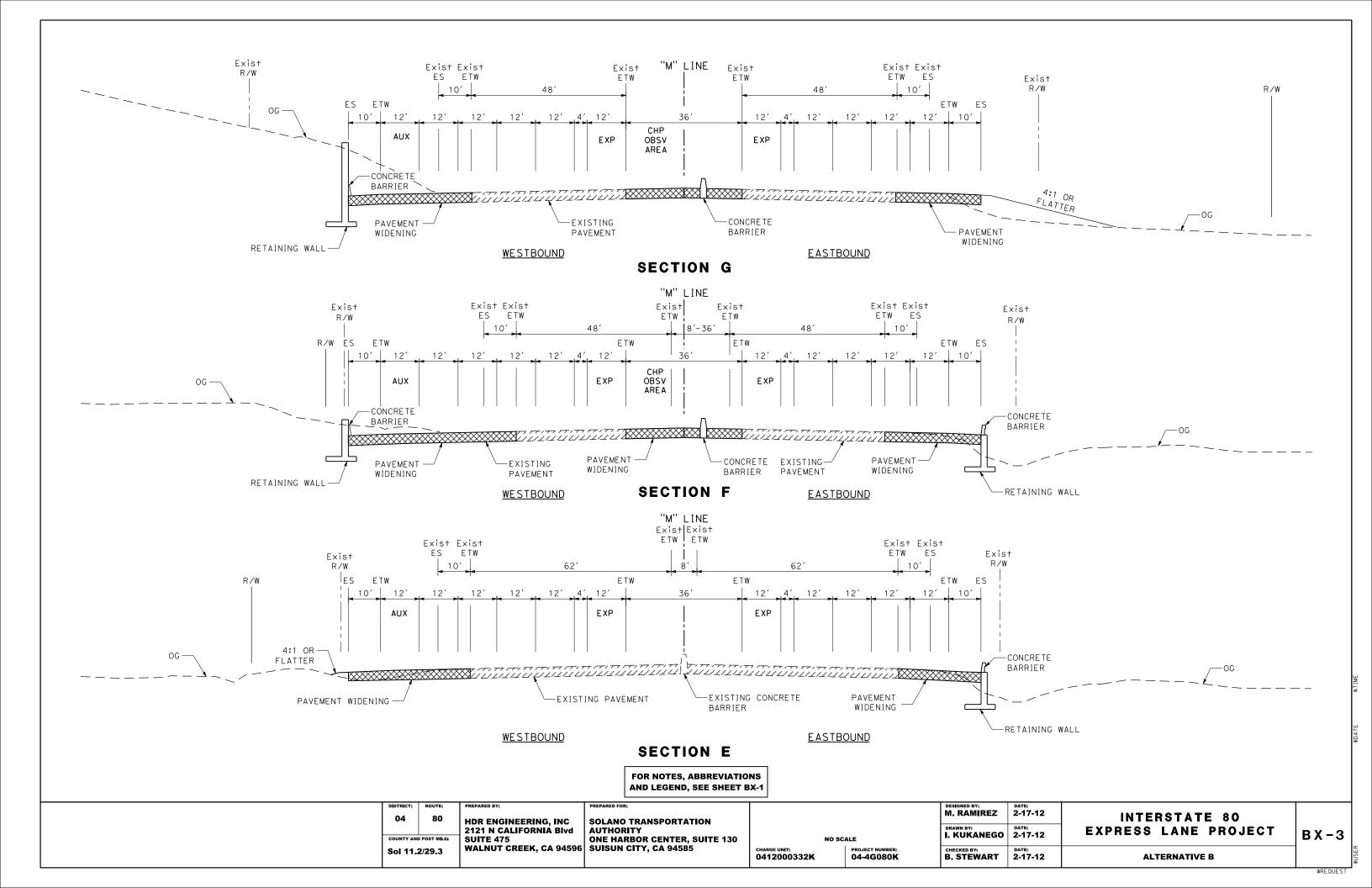
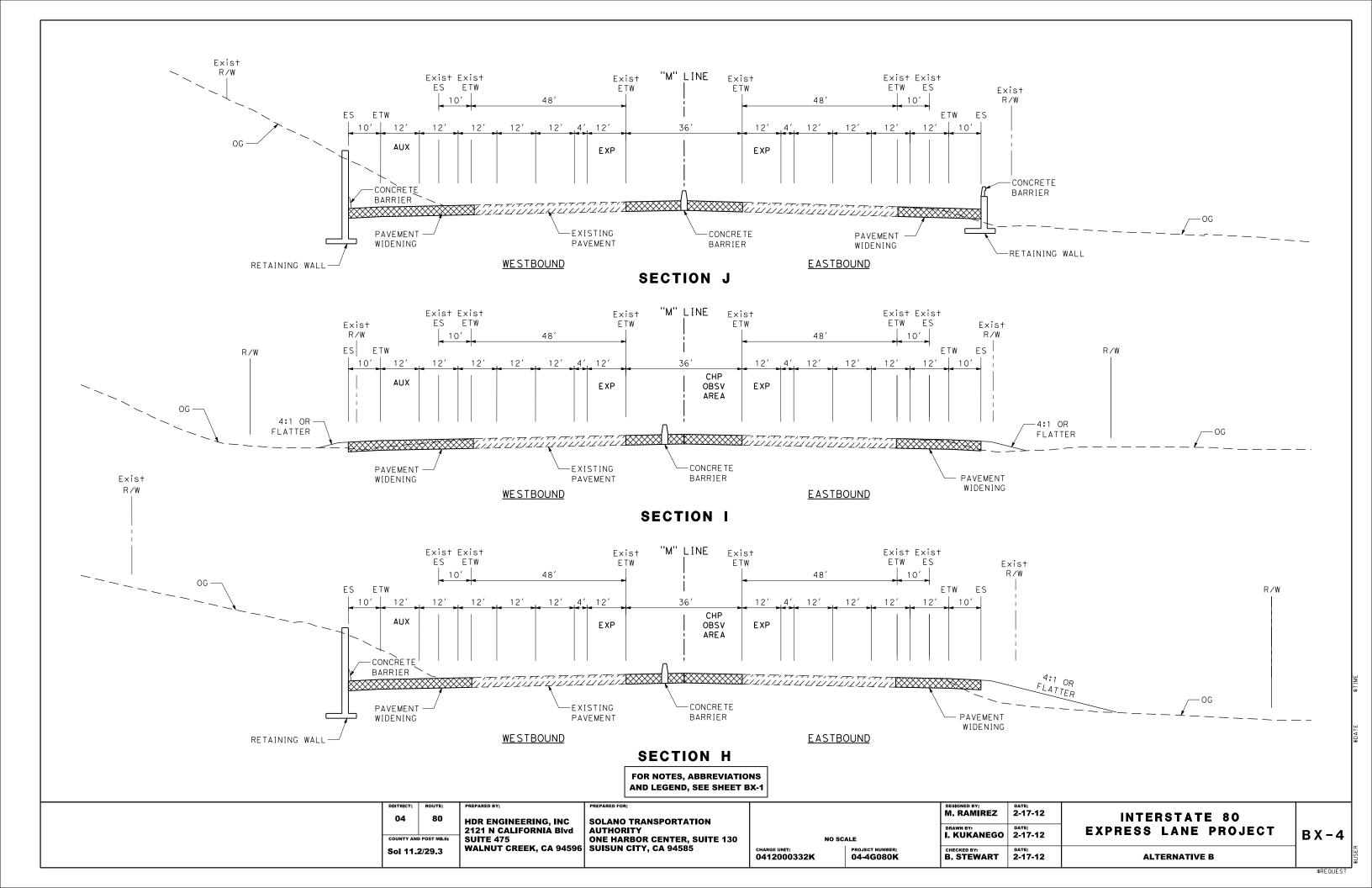
ATTACHMENT B

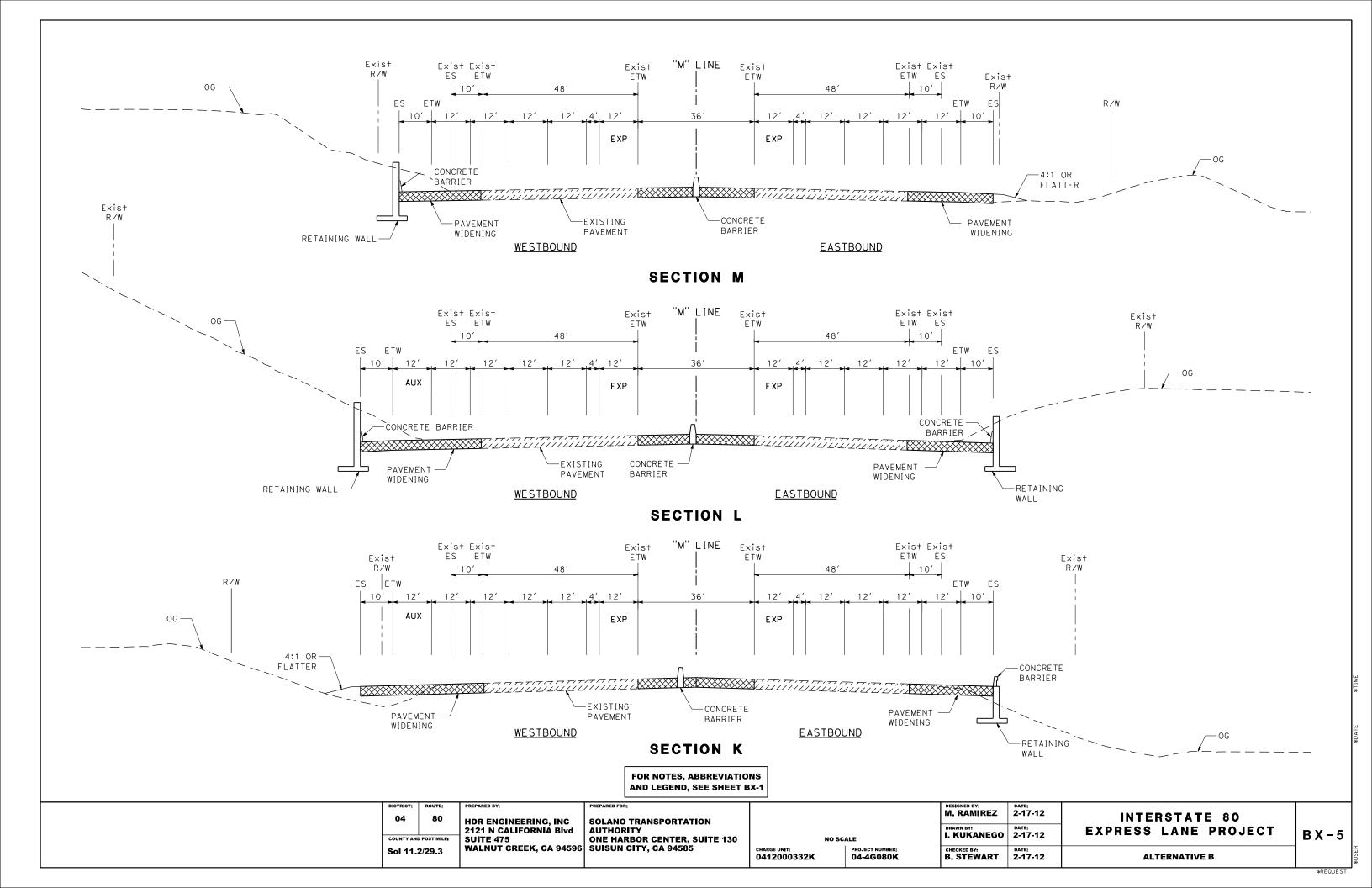
Alternative B Layouts and Typical Cross Sections

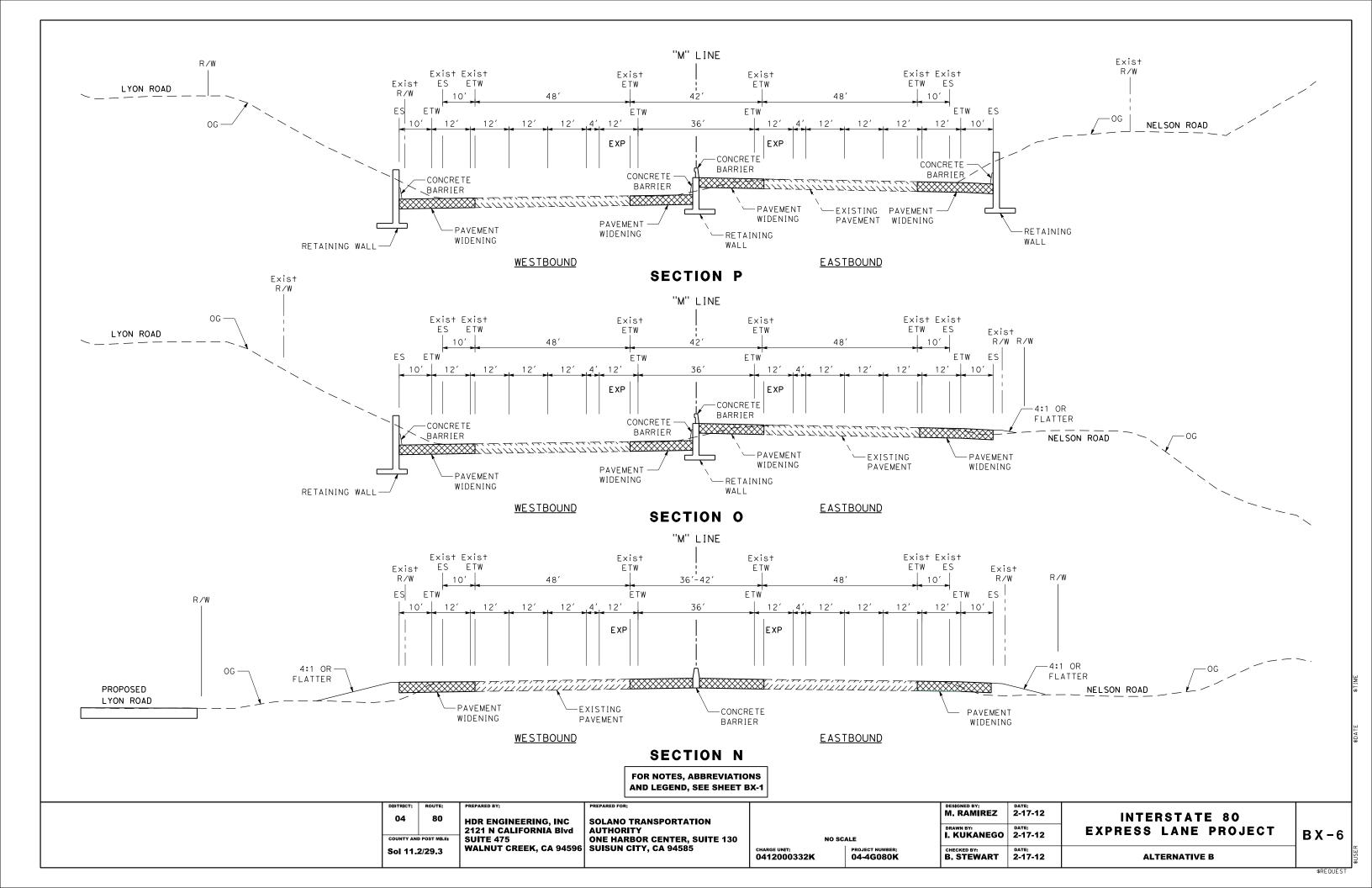


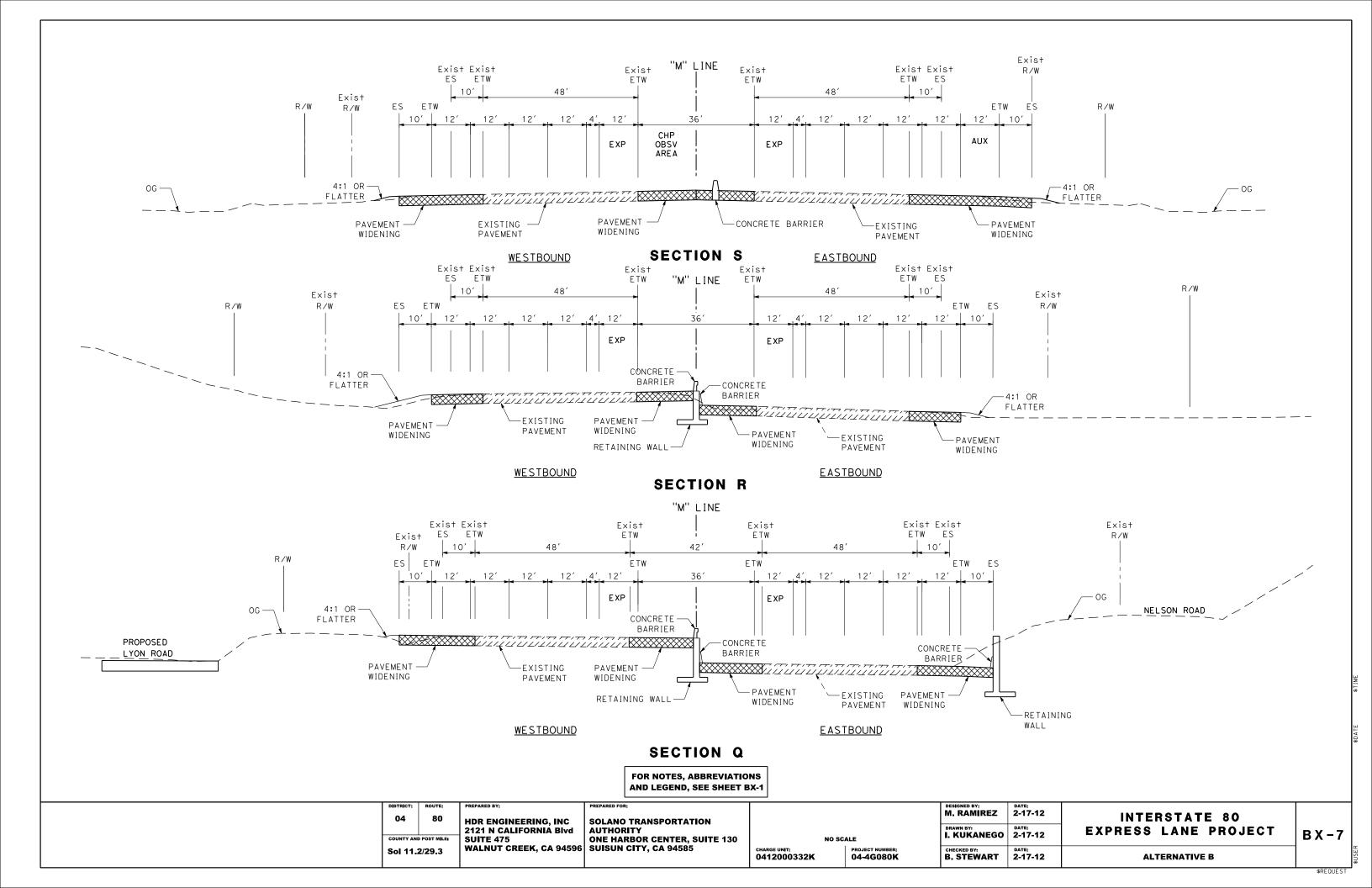


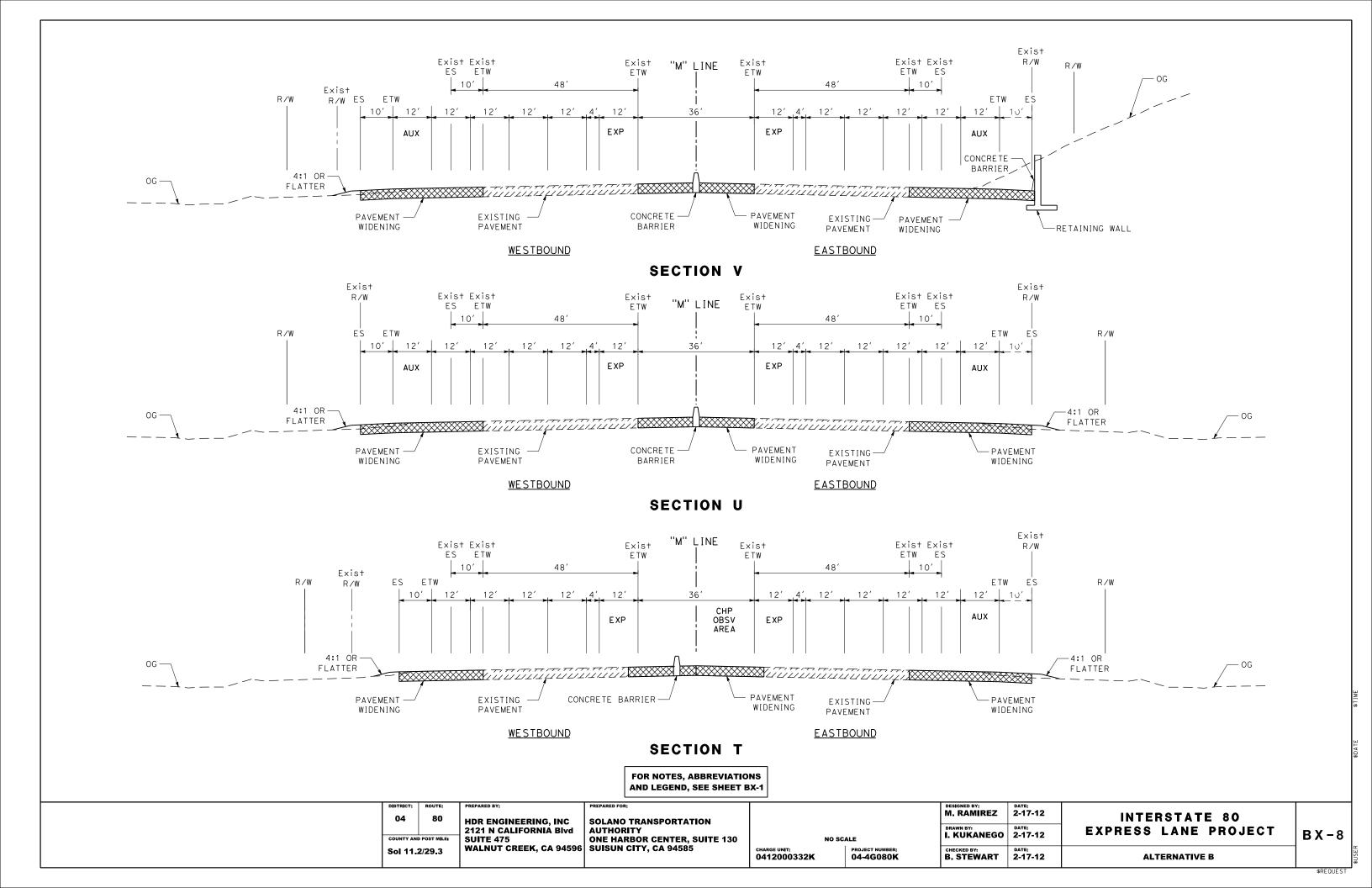


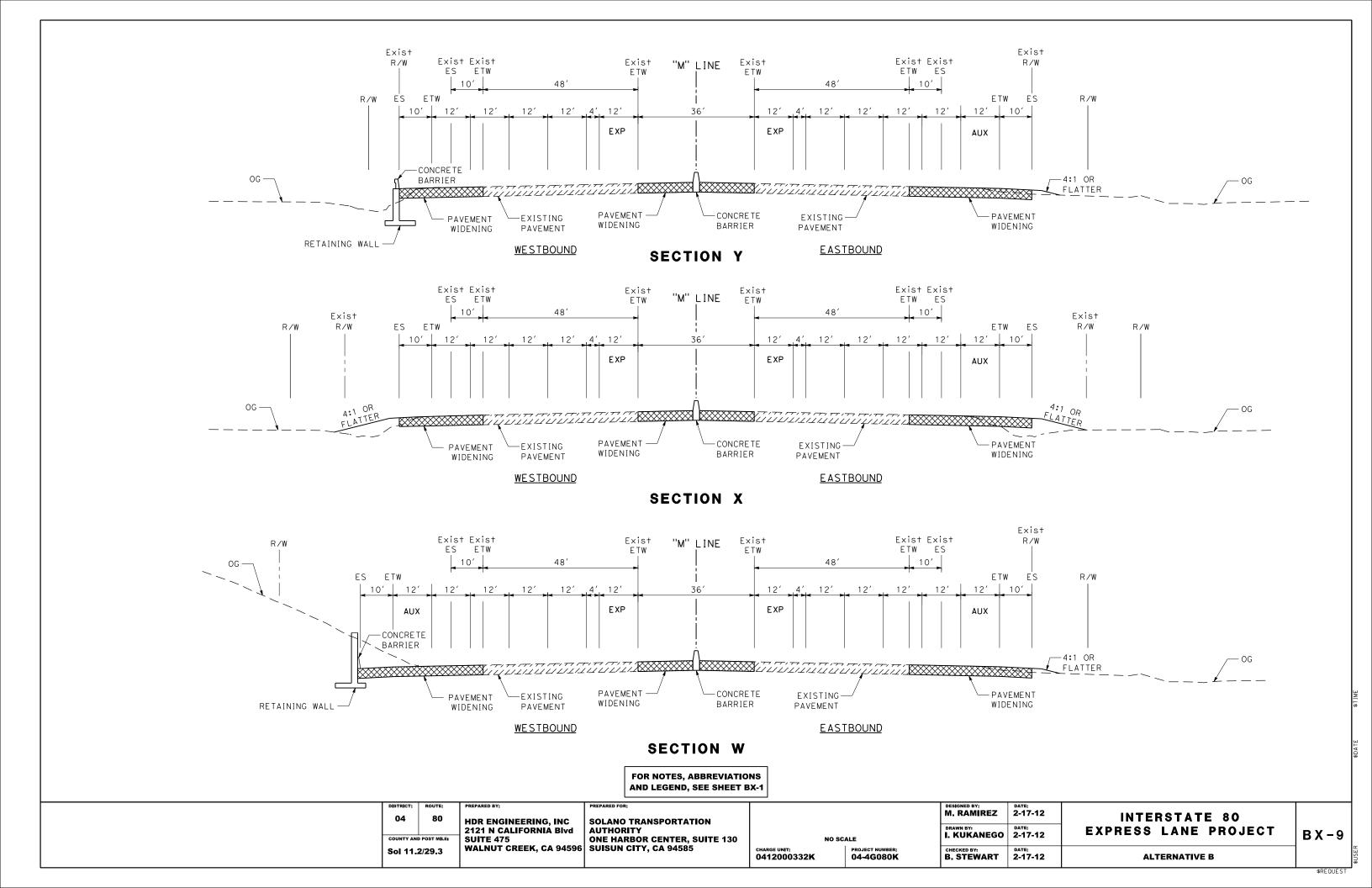


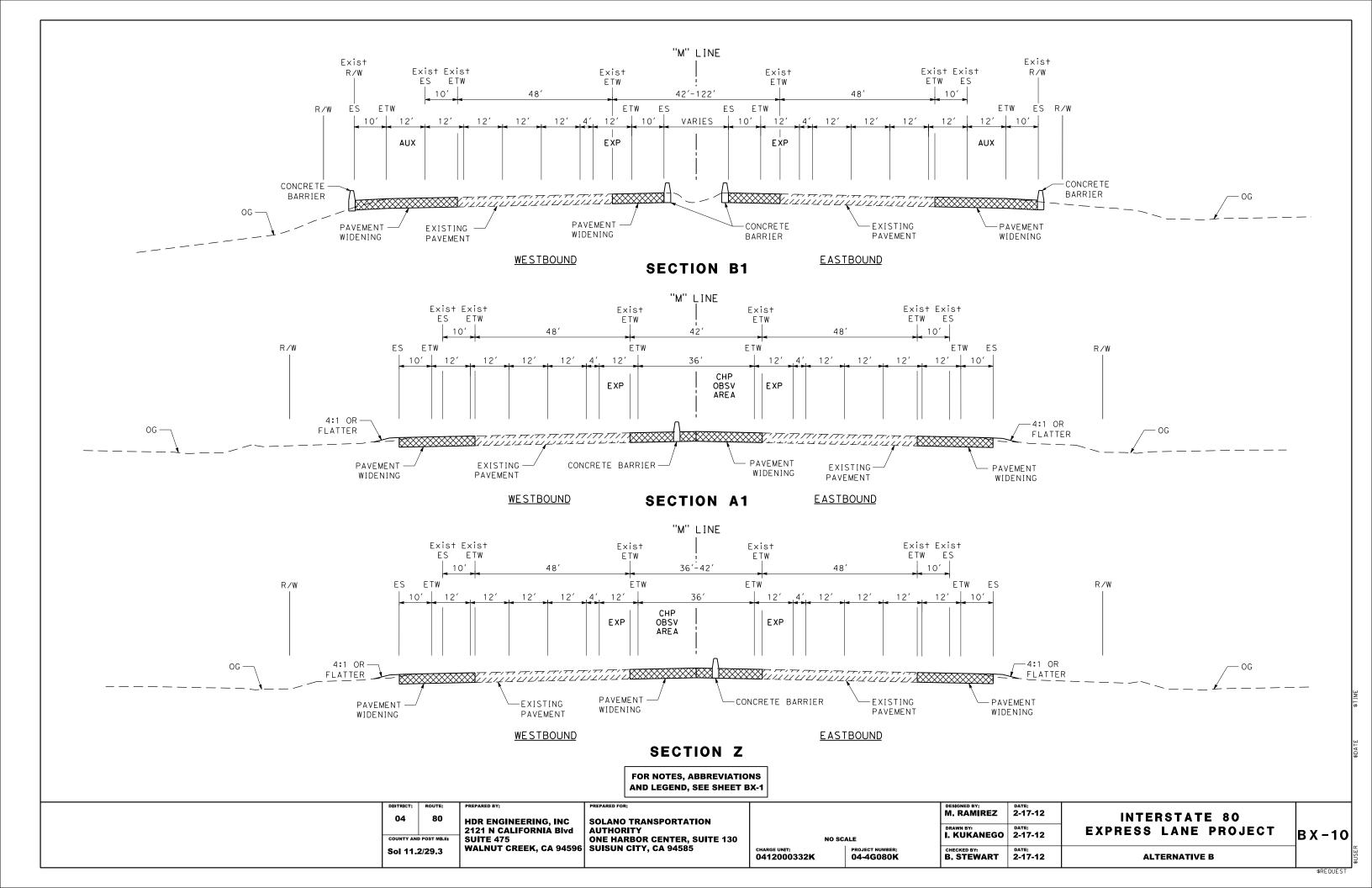


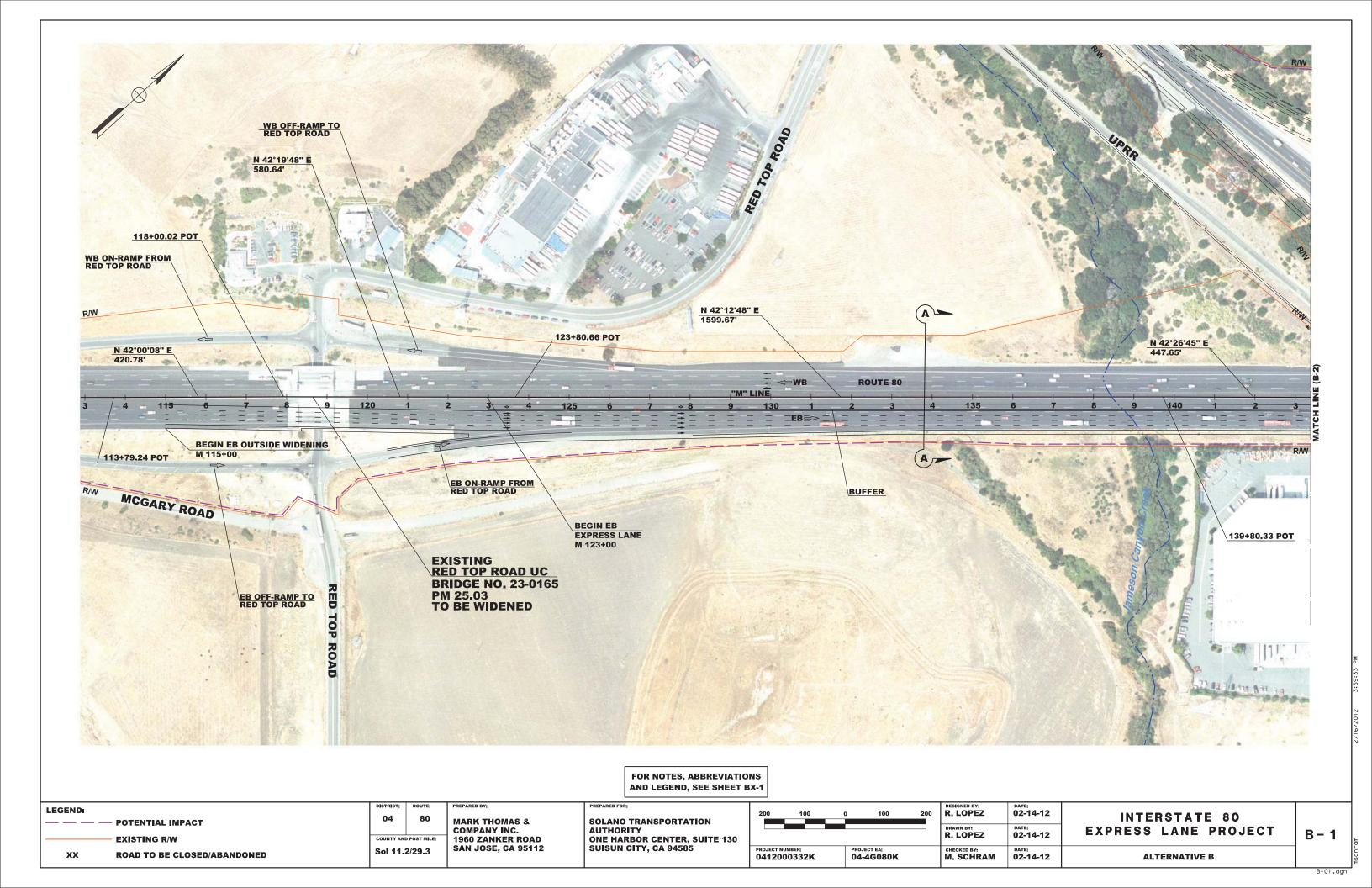


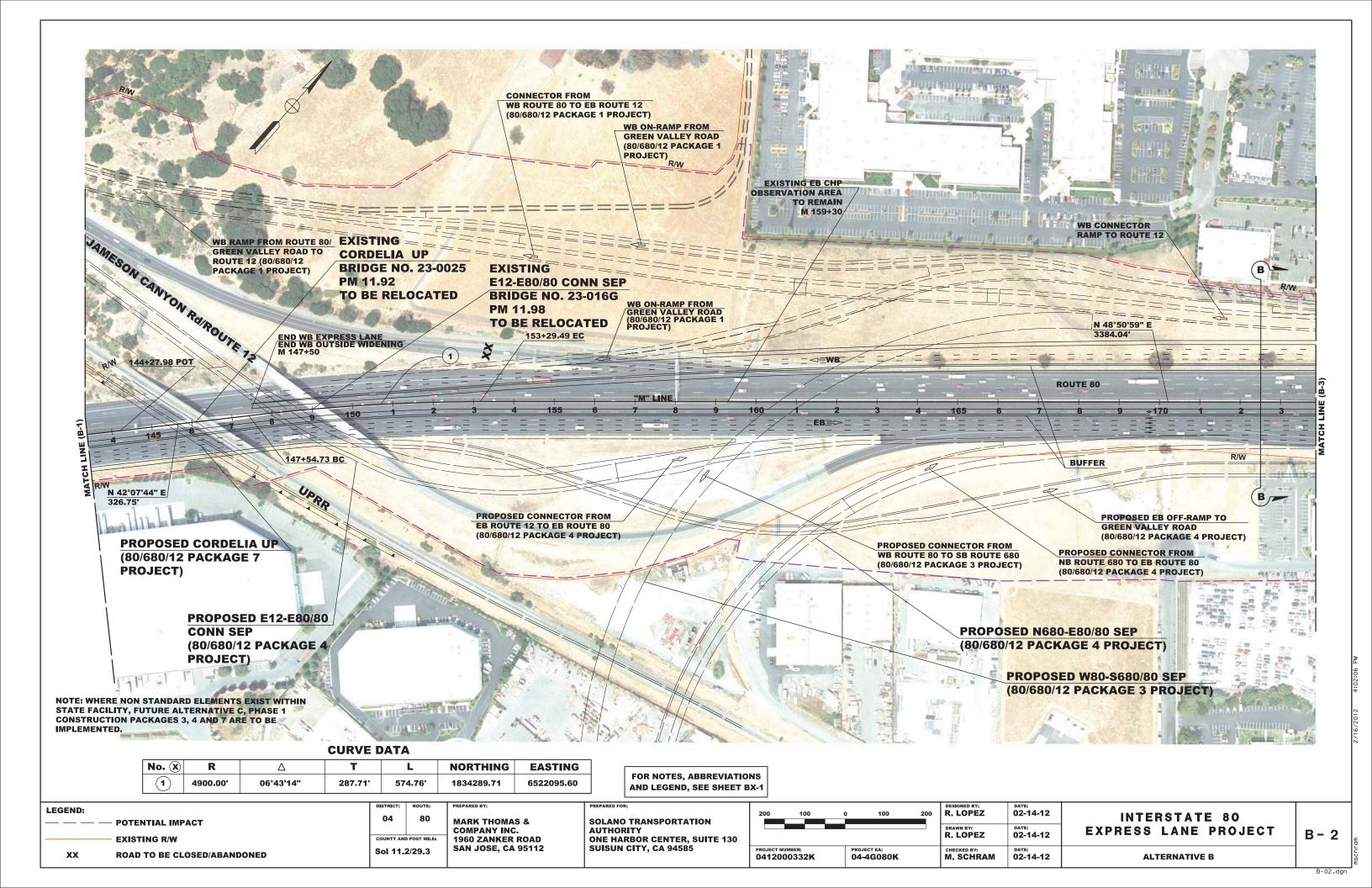


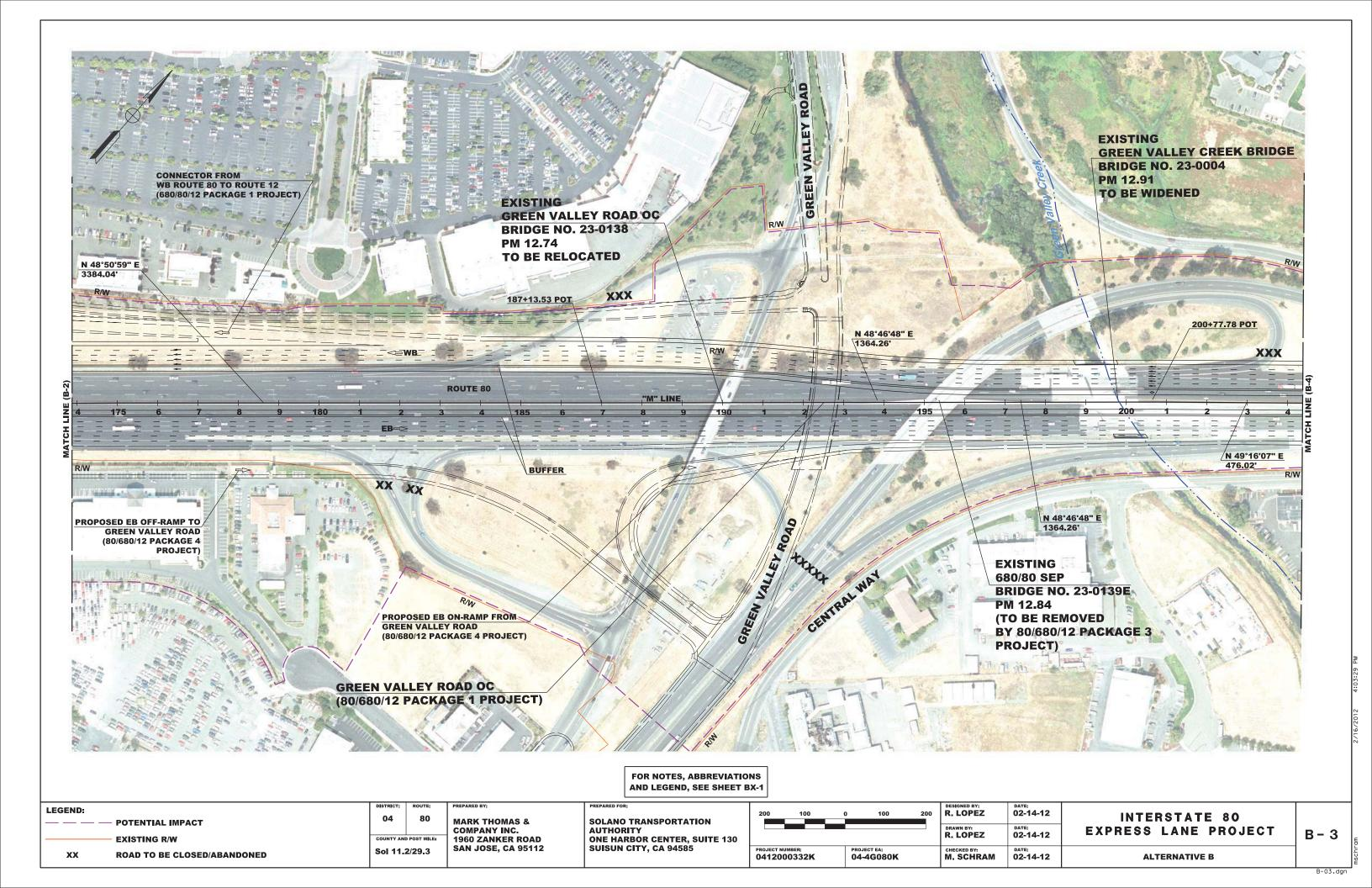


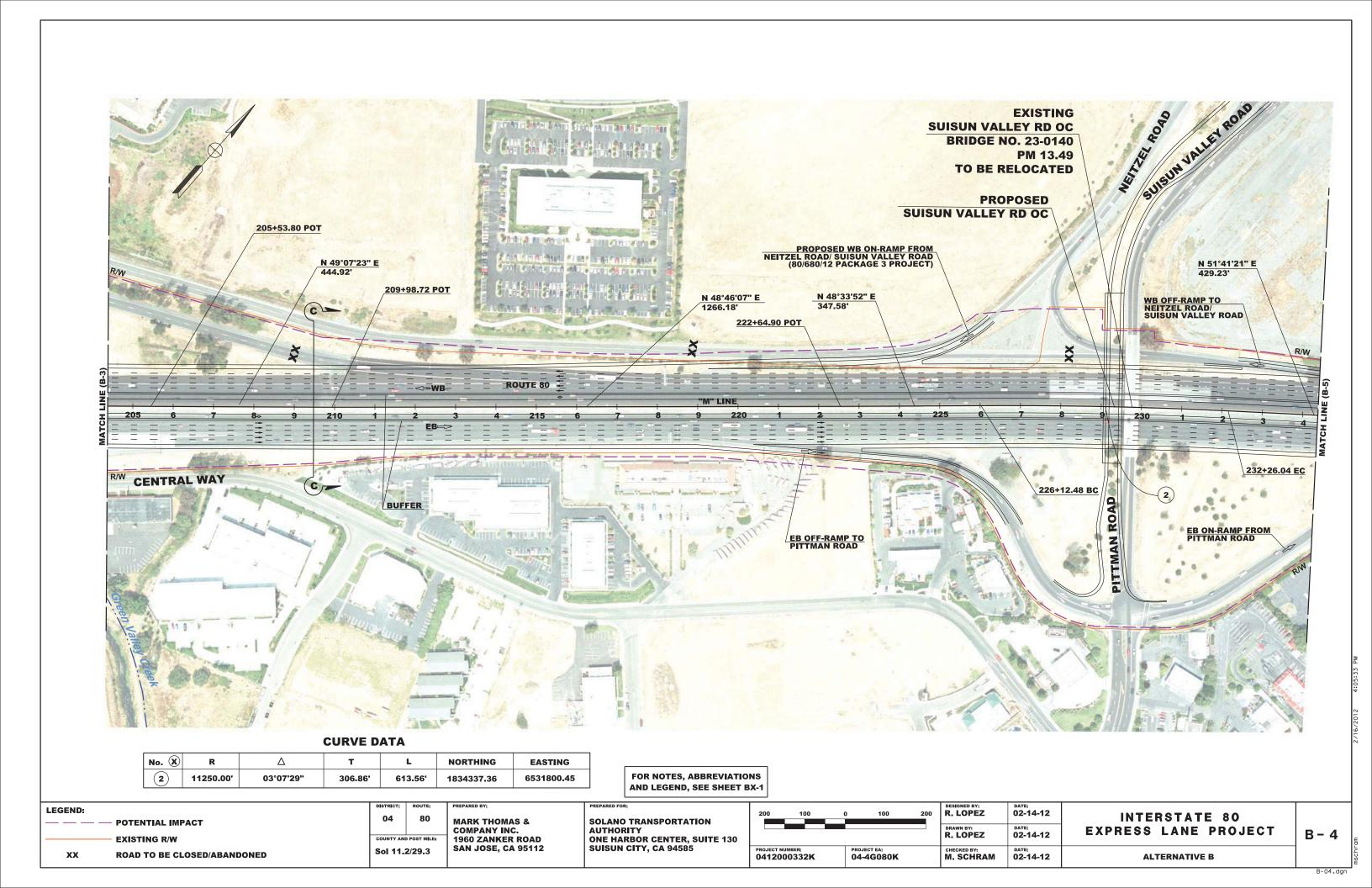


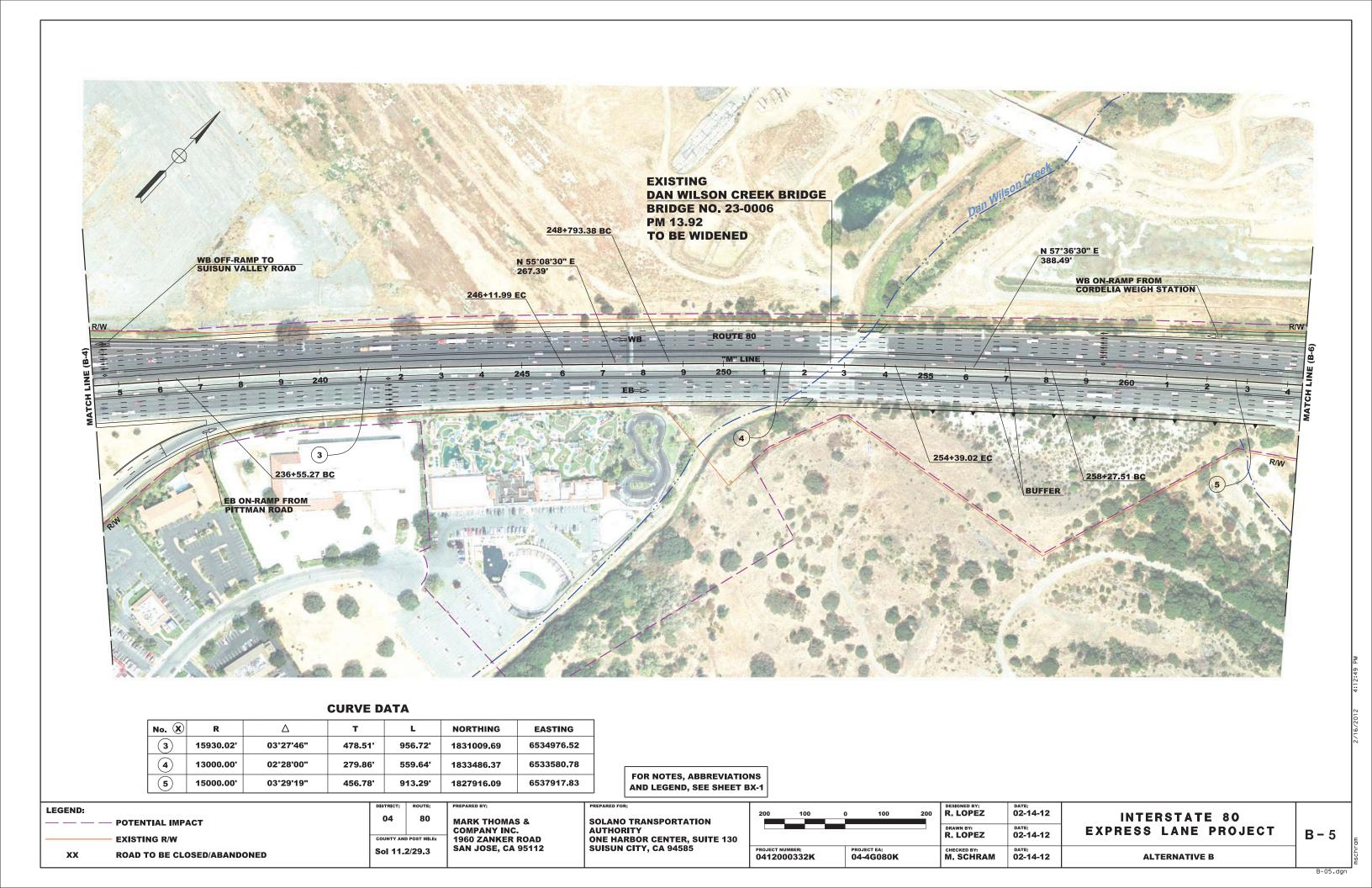


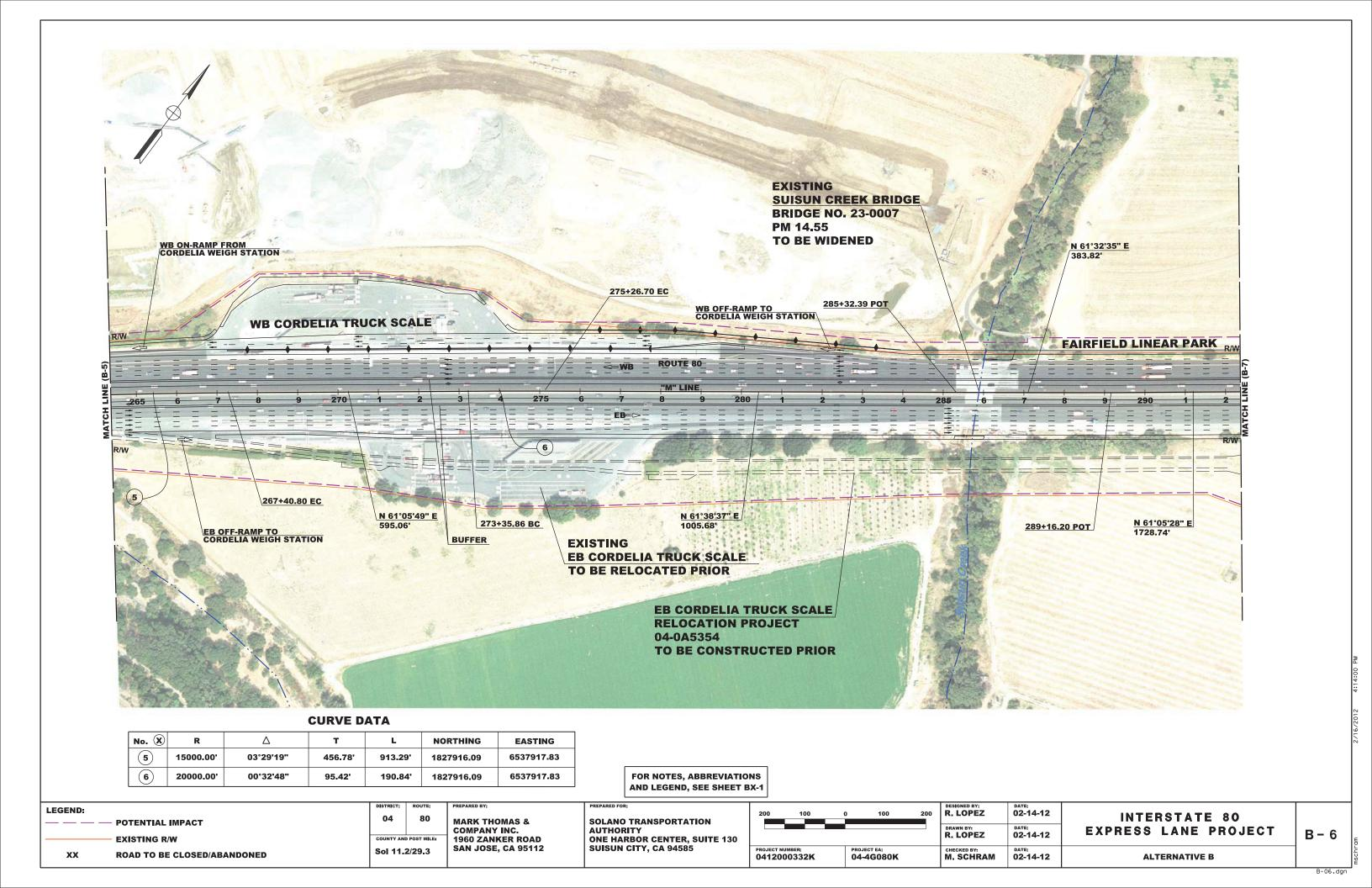


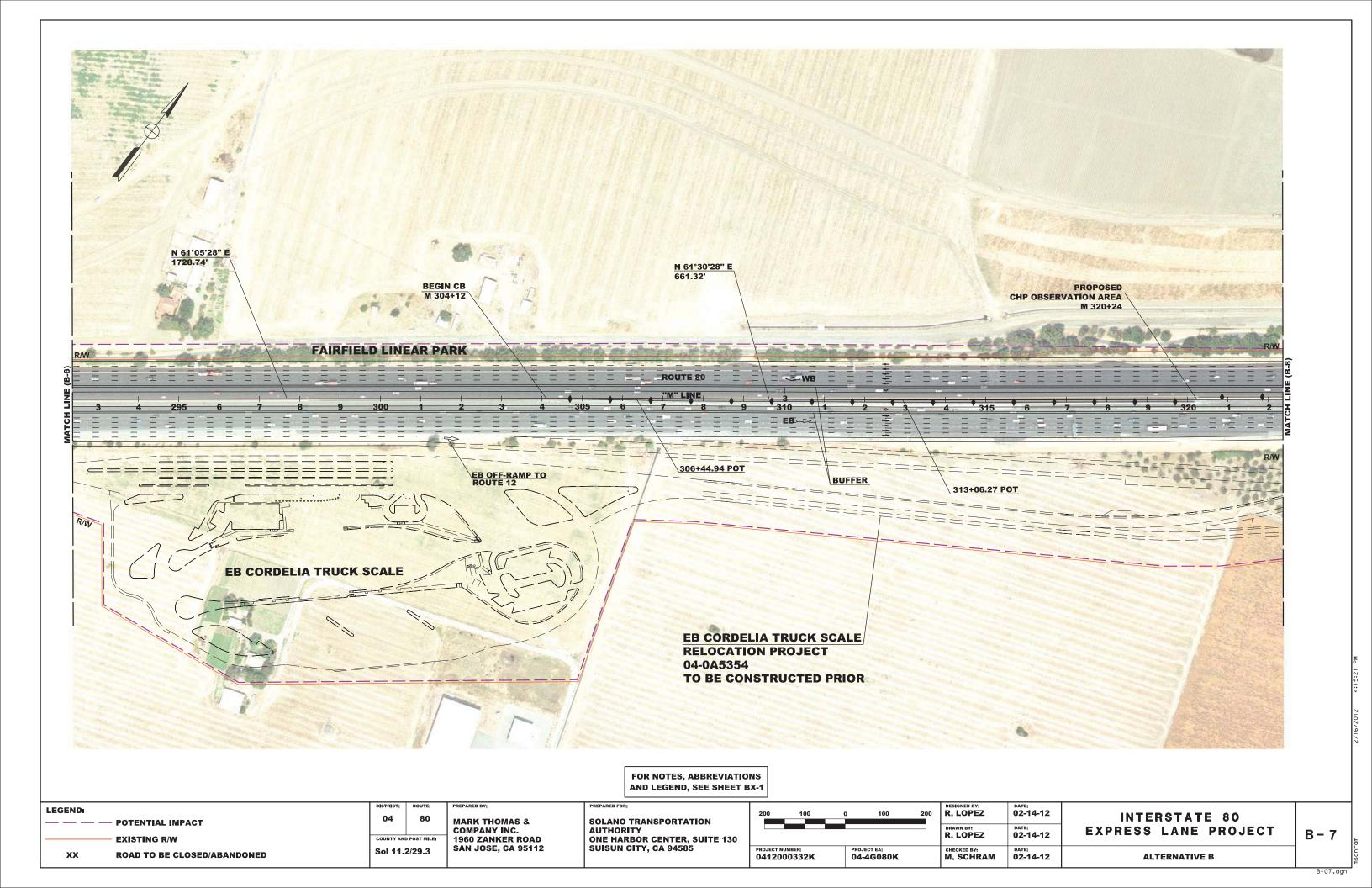


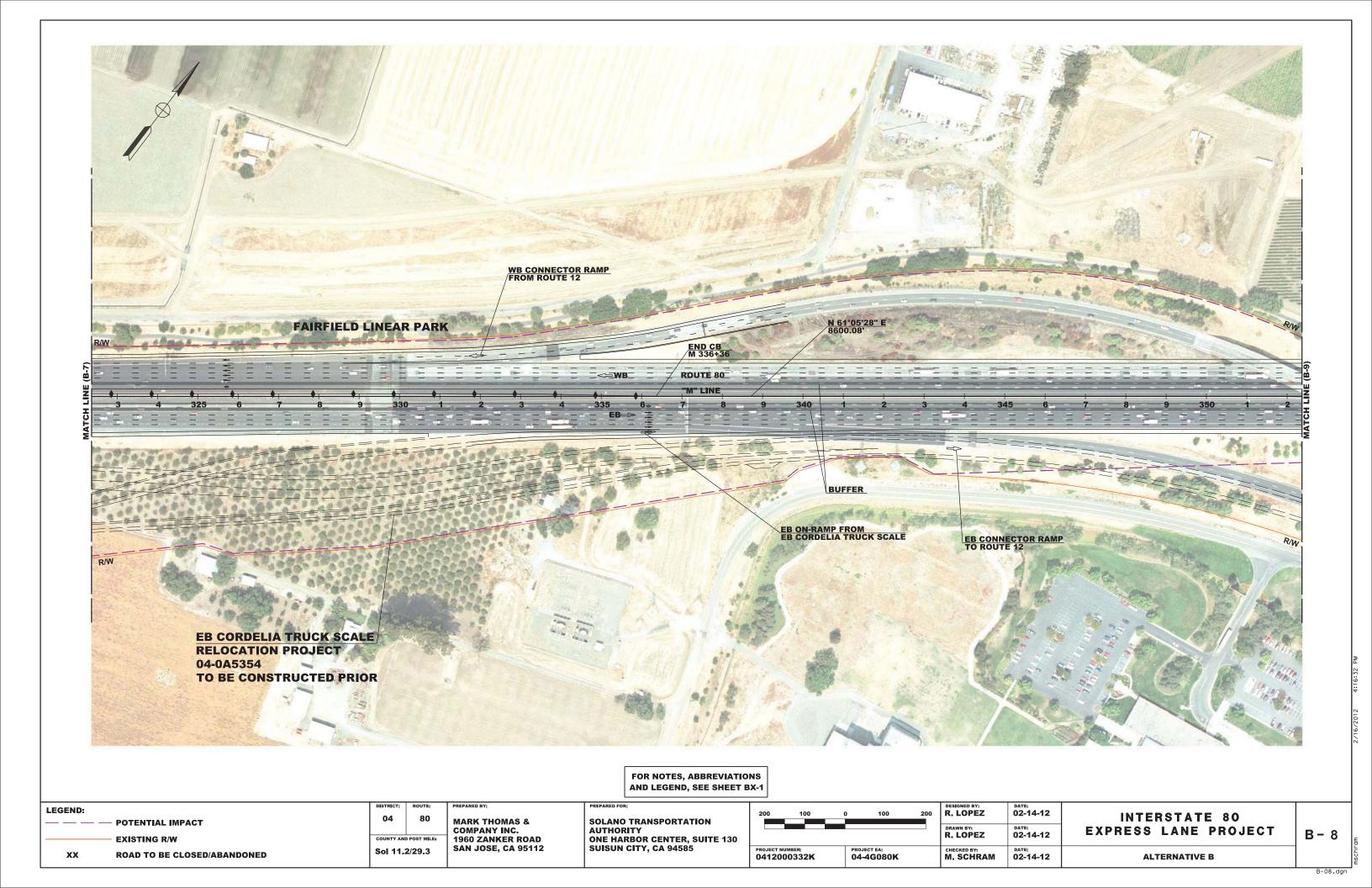


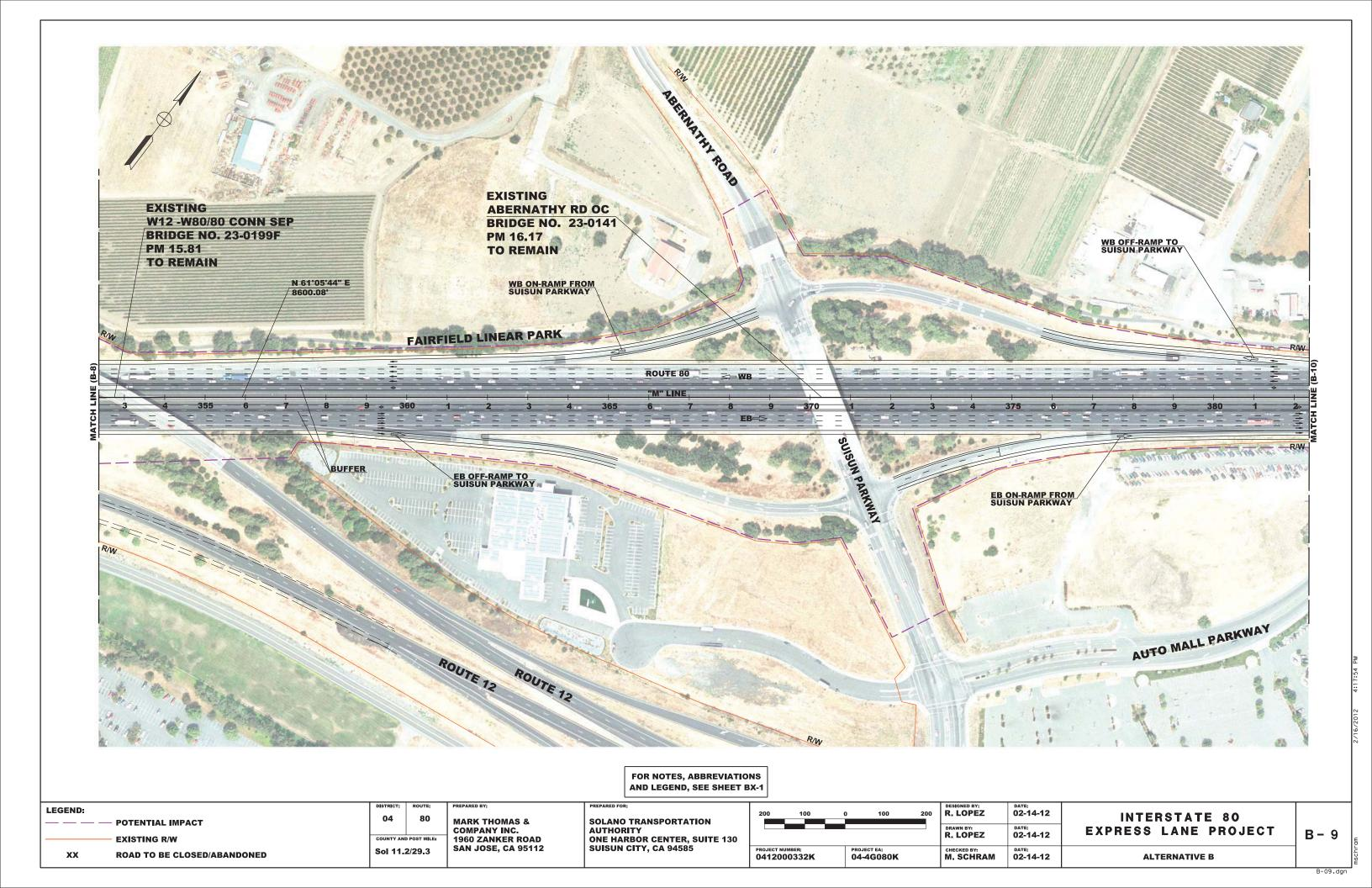


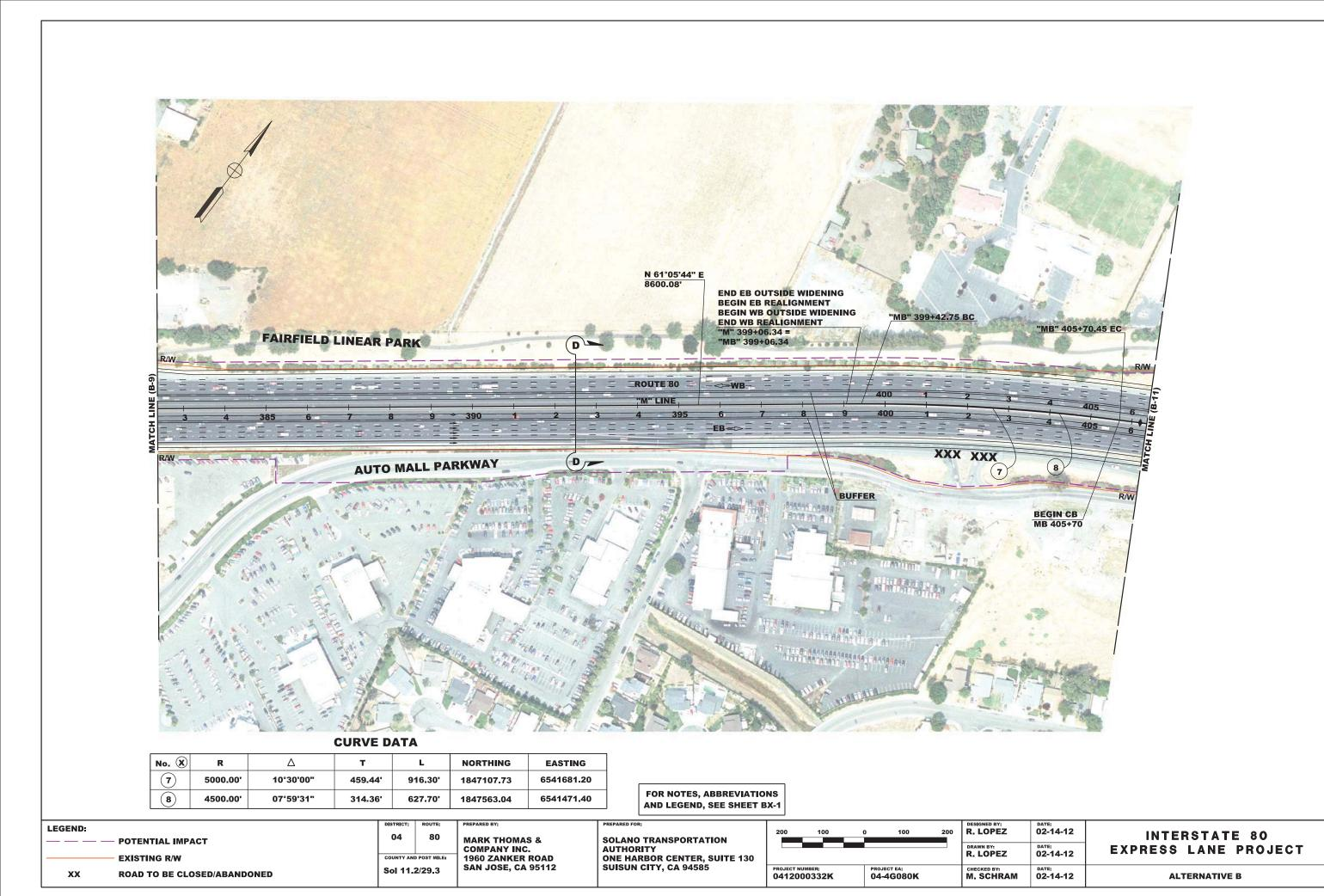




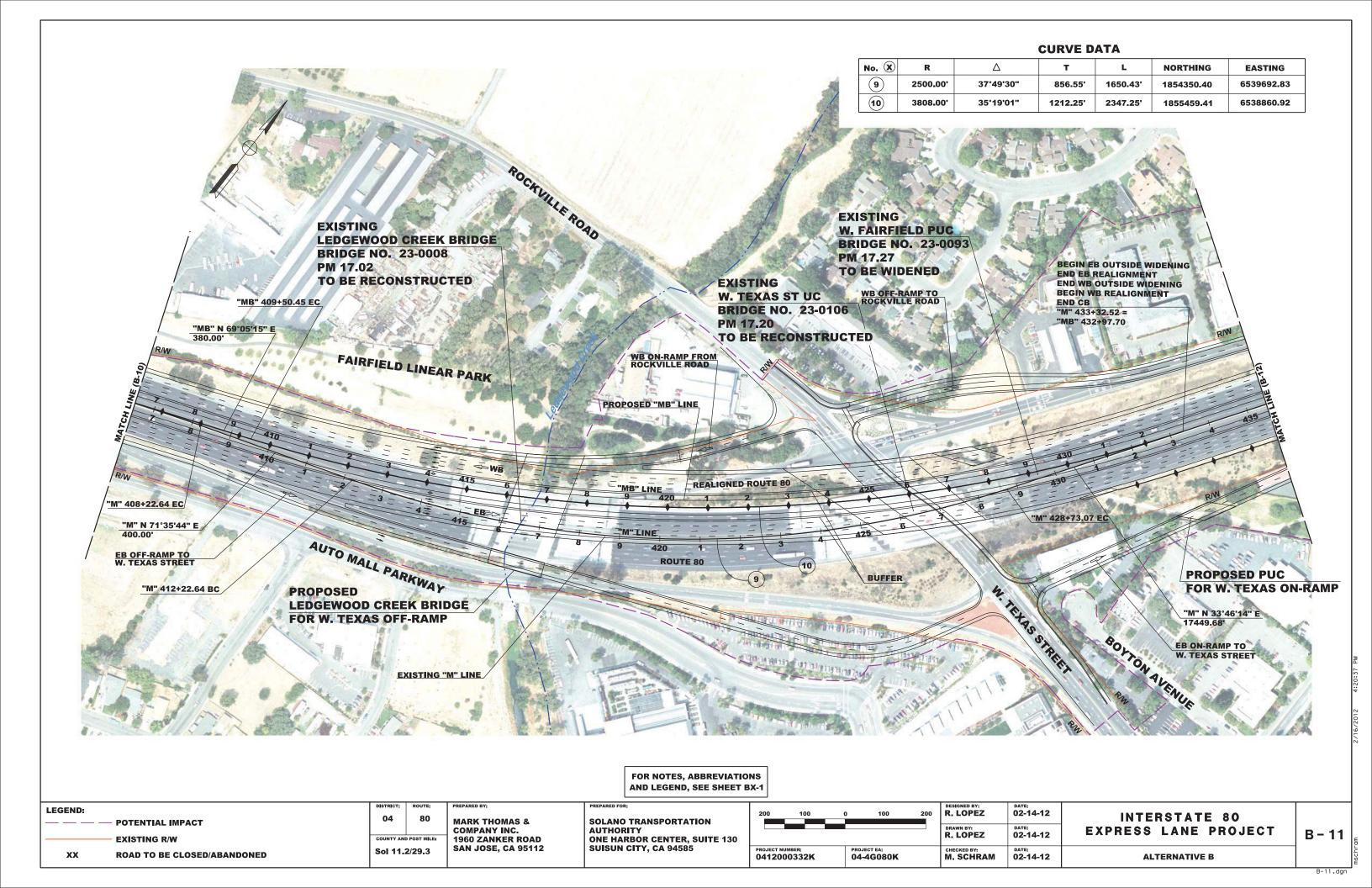


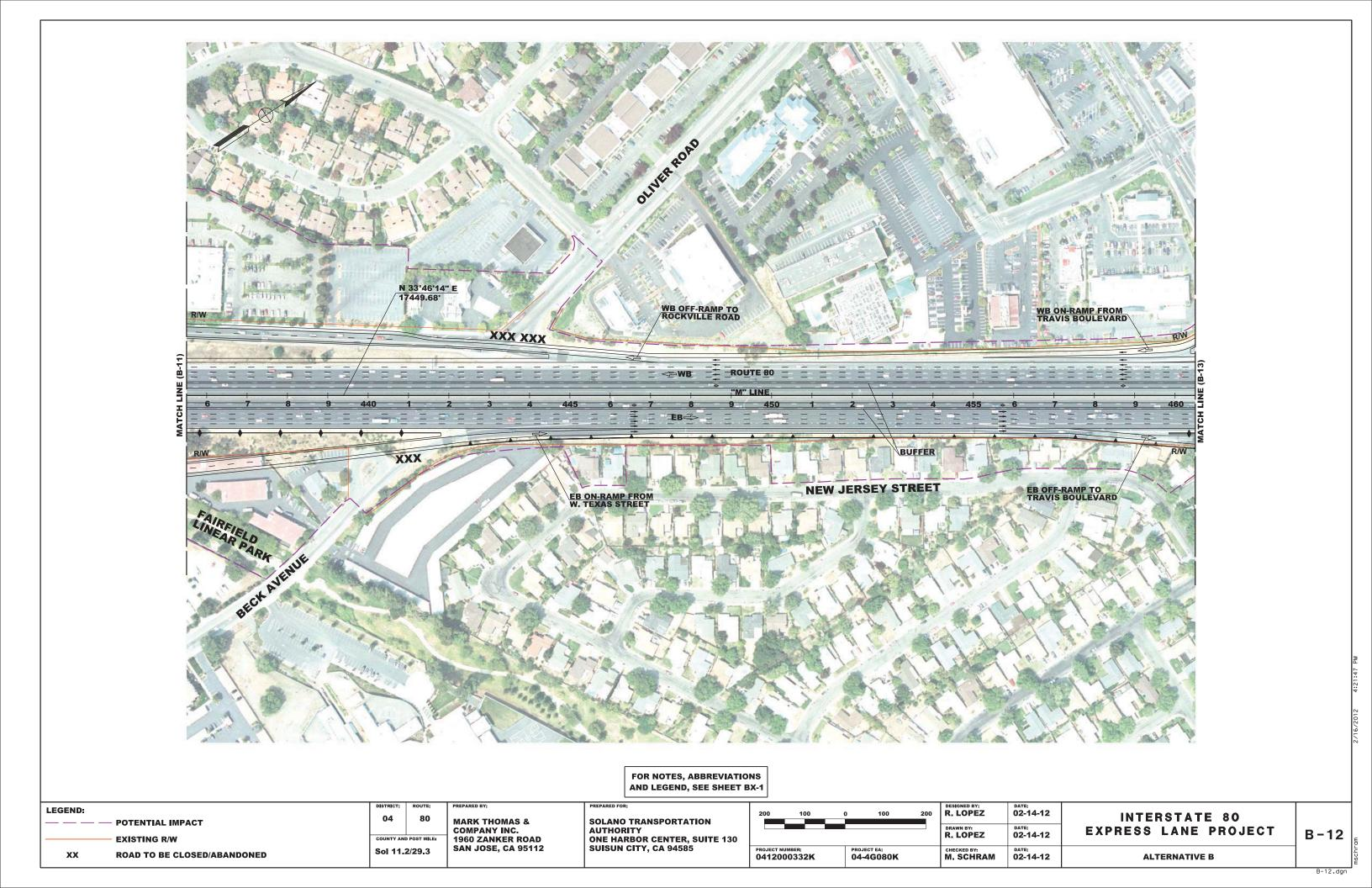


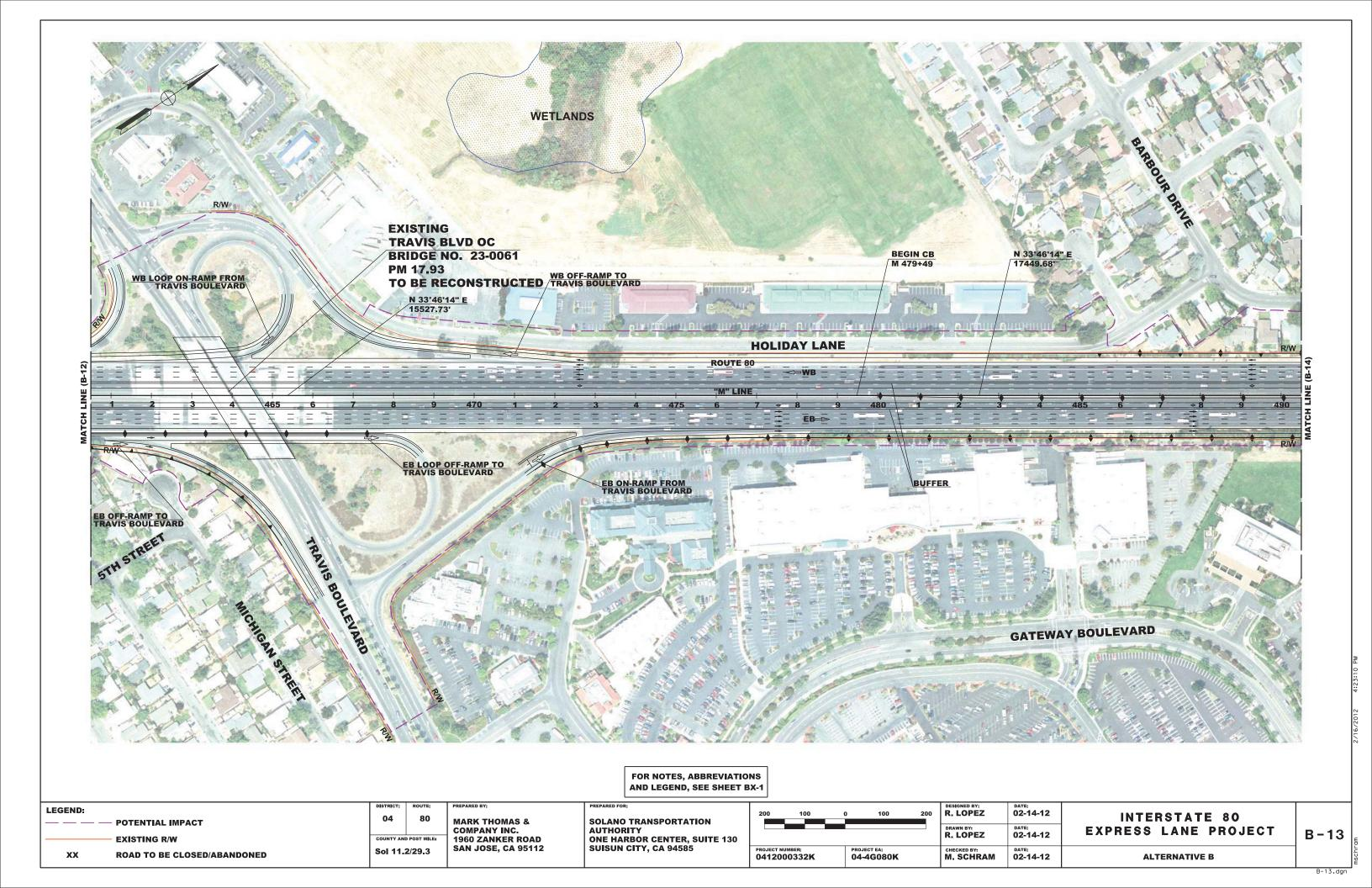


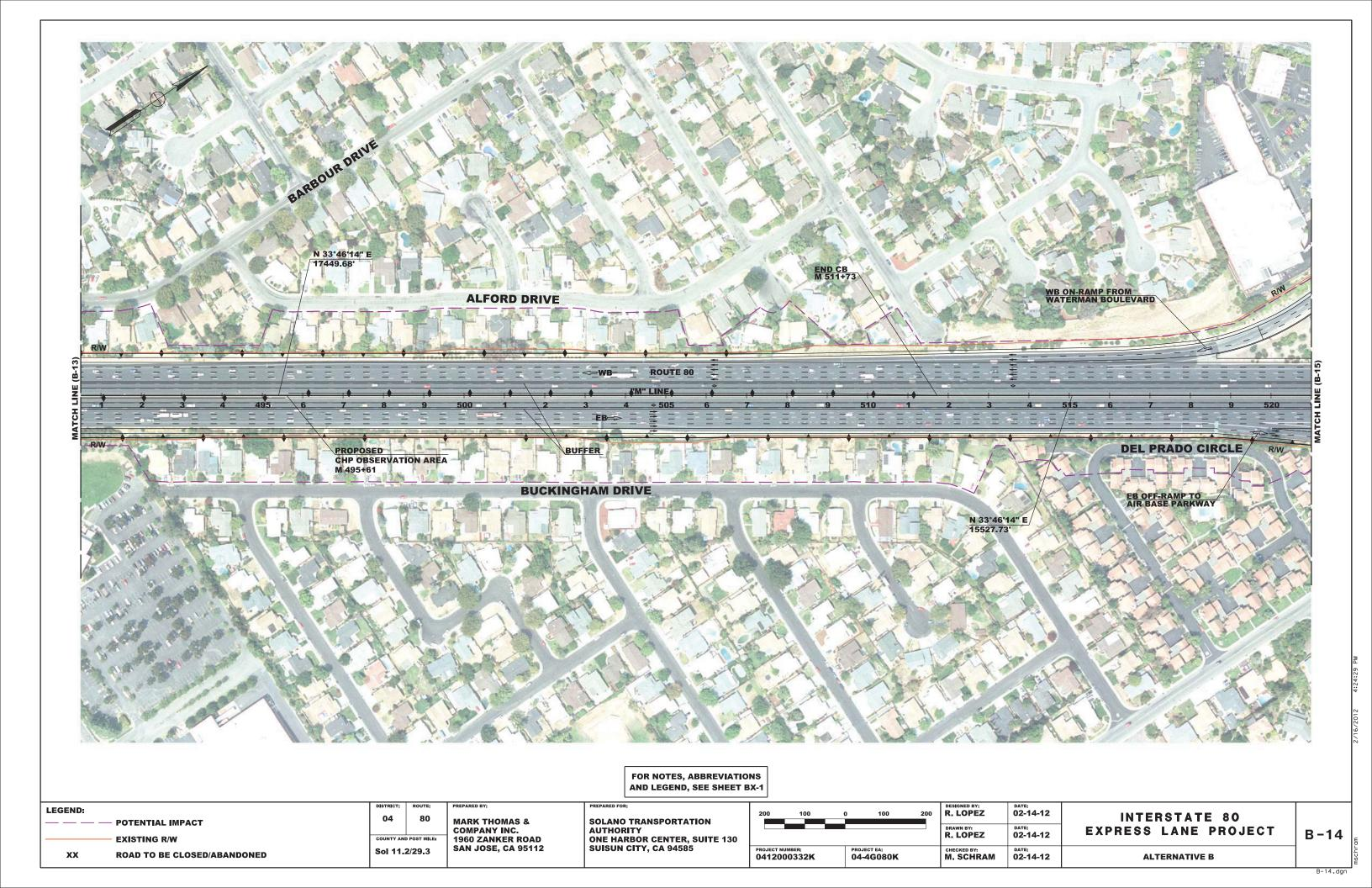


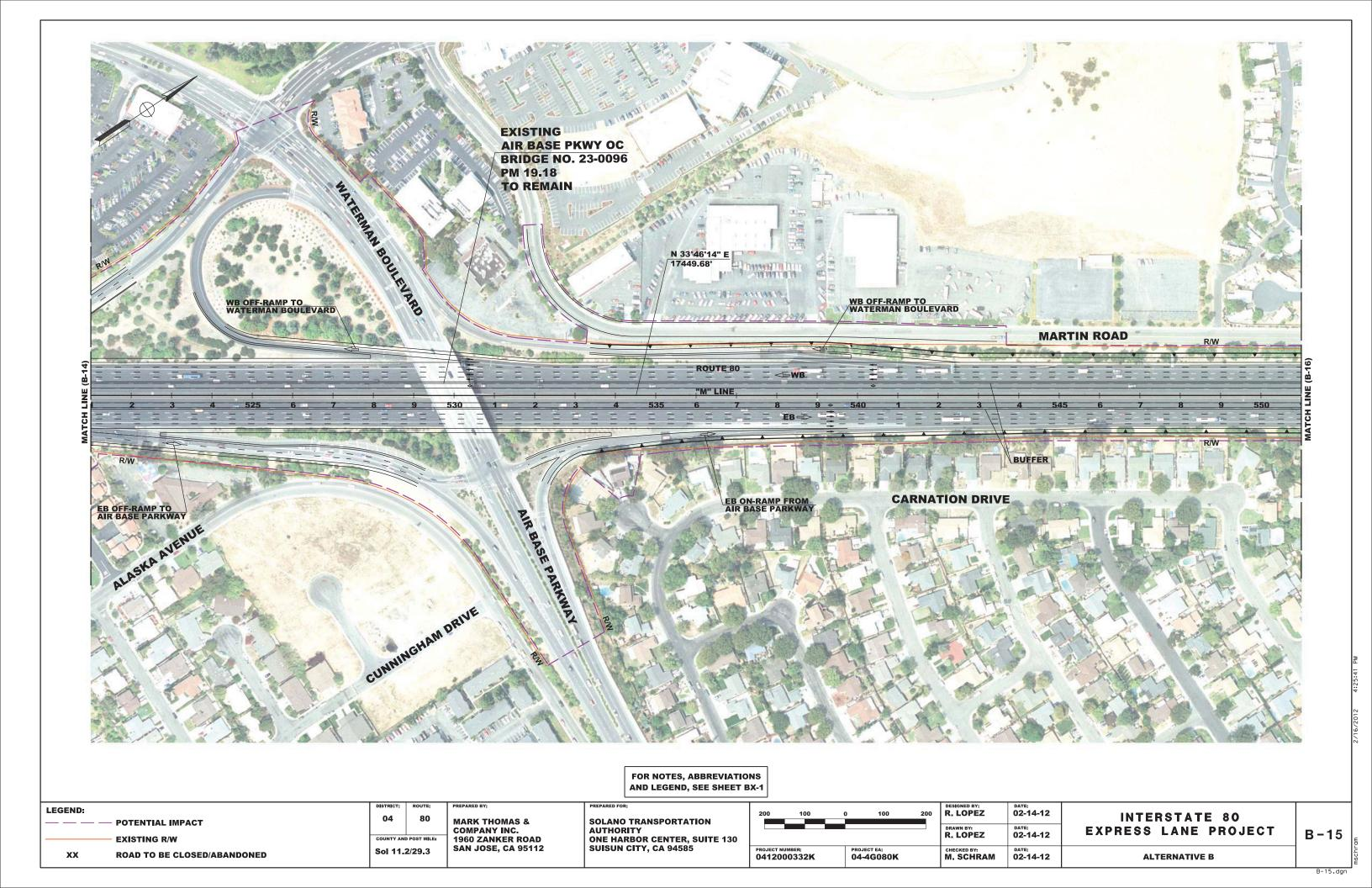
B-10



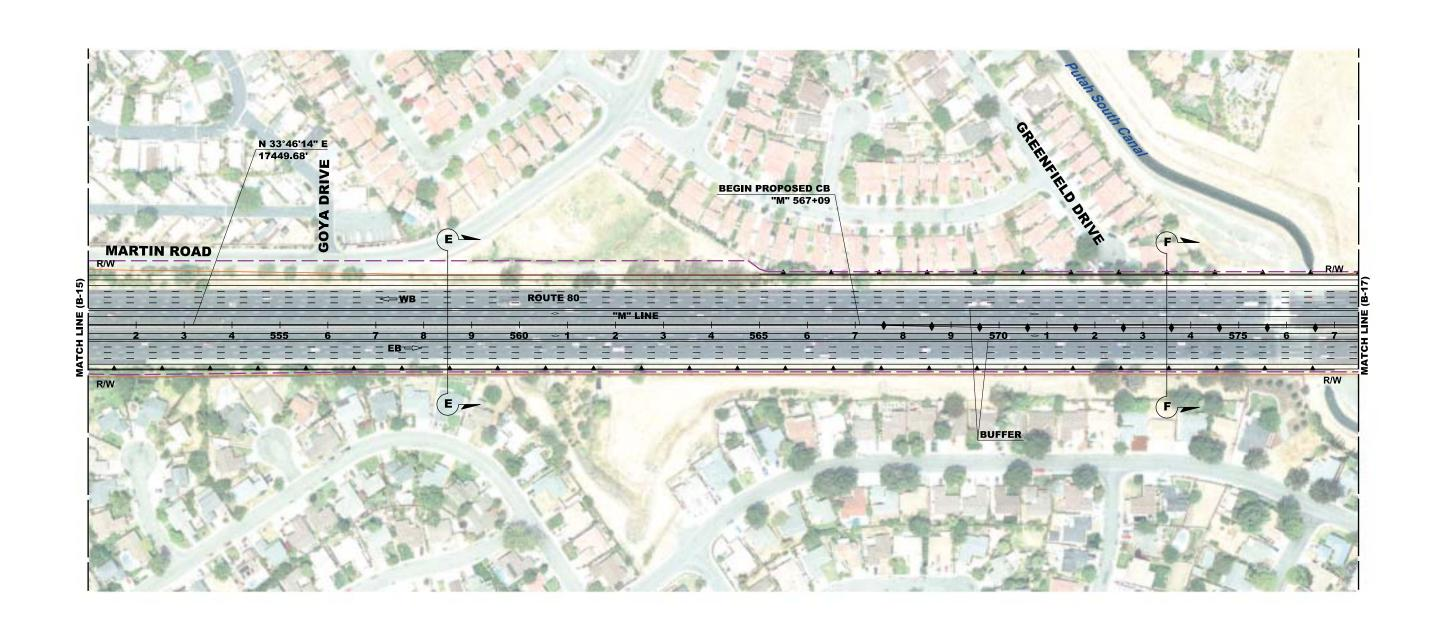








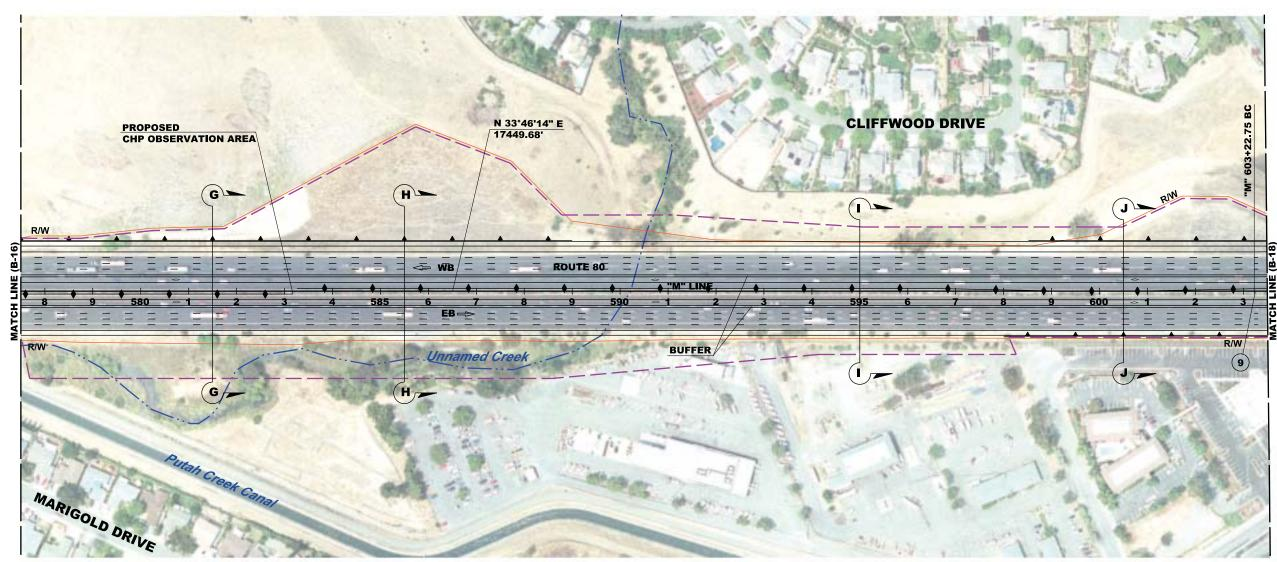




FOR NOTES AND ABBREVIATIONS, SEE SHEET BX-1

M. RAMIREZ 2-17-12 LEGEND: INTERSTATE 80 04 HDR 2121 N. CALIFORNIA BIVD SUITE 475 WALNUT CREEK, CA 94596 SOLANO TRANSPORTATION AUTHORITY ONE HARBOR CENTER, SUITE 130 SUISUN CITY, CA 94585 **POTENTIAL IMPACT** EXPRESS LANE PROJECT I. KUKANEGO 2-17-12 B-16 EXISTING R/W Sol 11.2/29.3 CHECKED BYI
B. STEWART 2-17-12 PROJECT EAI 04-4G080K 0412000332K XX ROAD TO BE CLOSED/ABANDONED ALTERNATIVE B



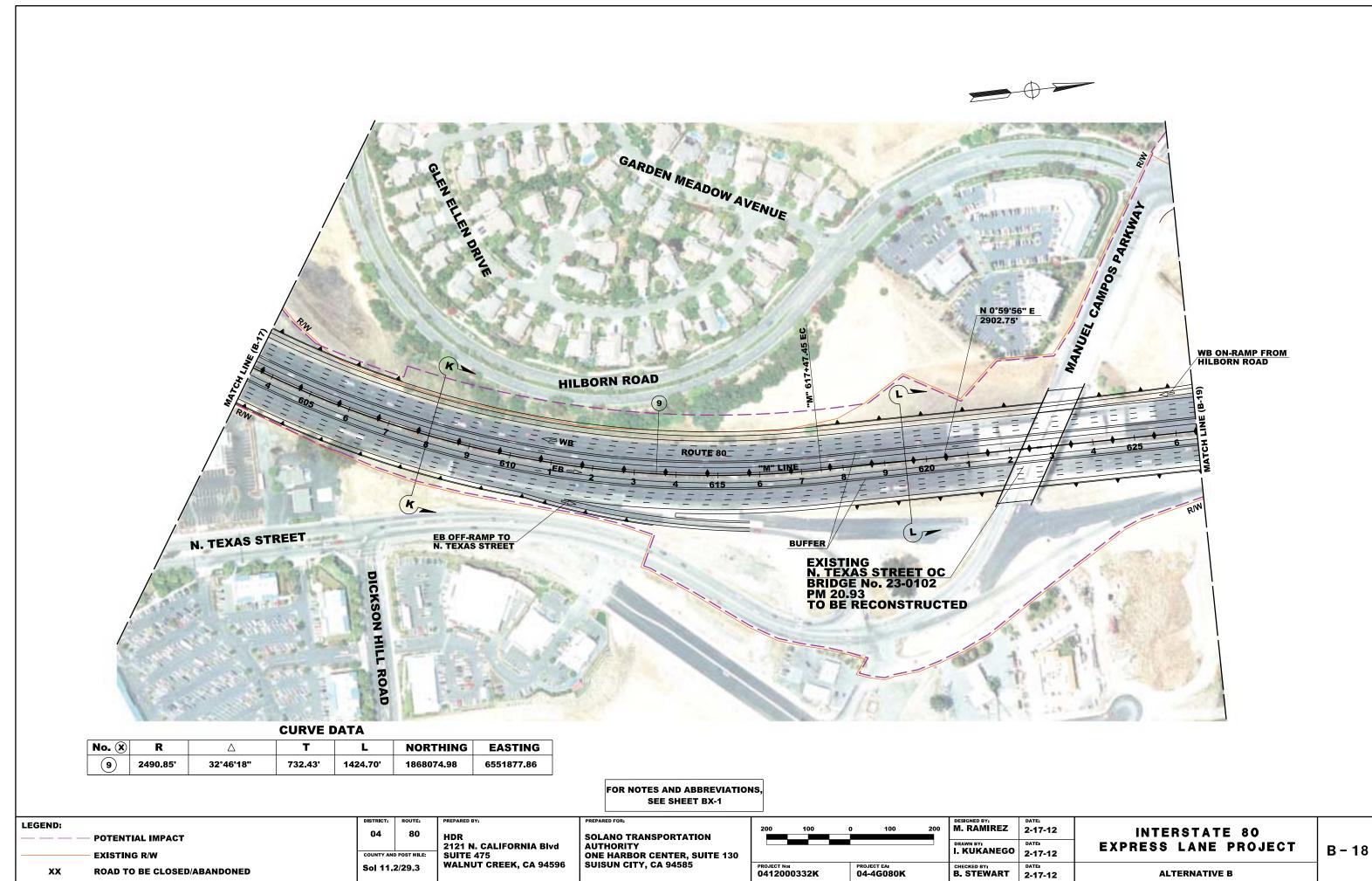


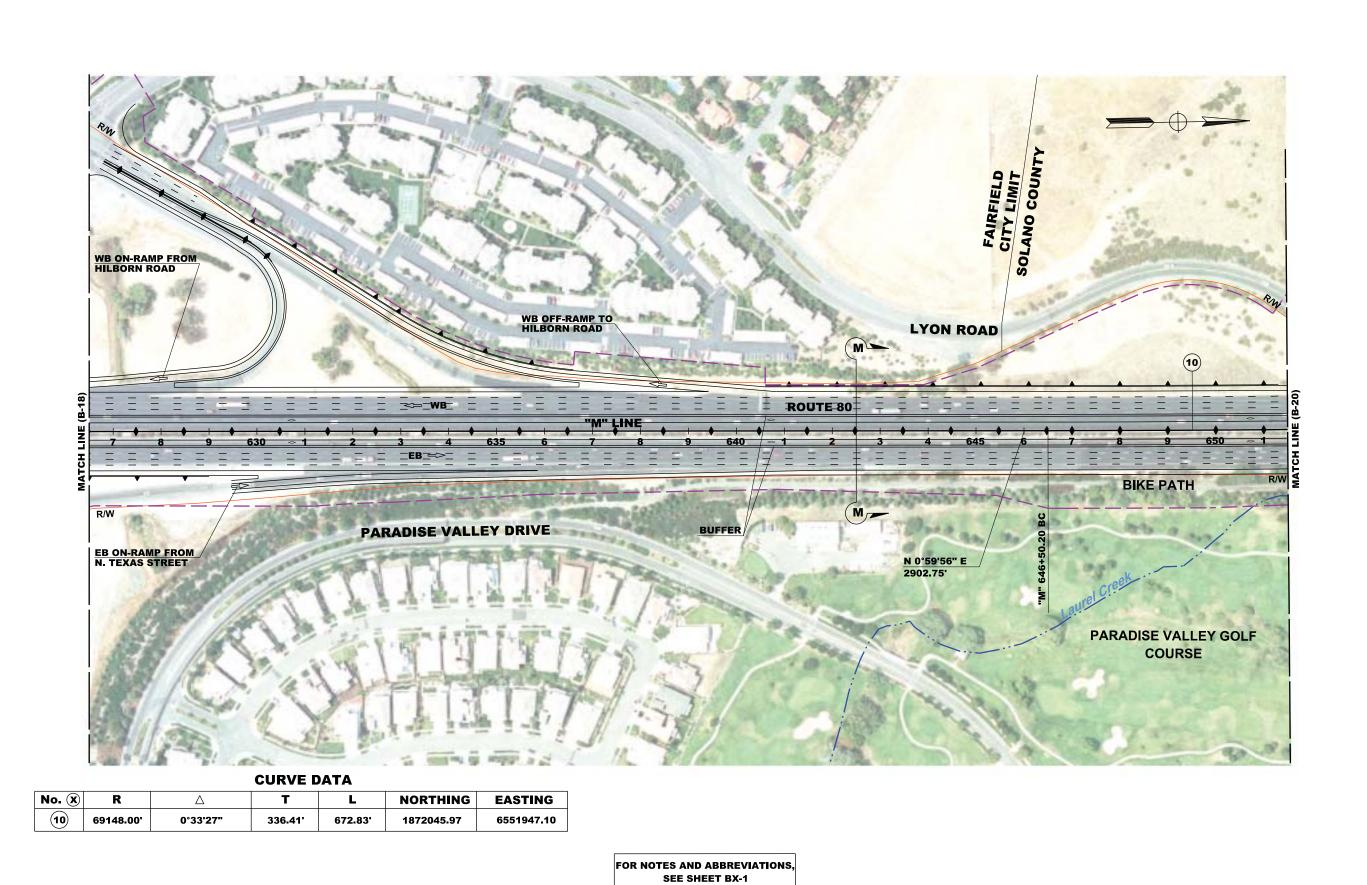
CURVE DATA

No. 🗴	R	Δ	Т	L	NORTHING	EASTING
9	2490.85'	32°46'18"	732.43'	1424.70'	1868074.98	6551877.86

FOR NOTES AND ABBREVIATIONS, SEE SHEET BX-1

LEGEND:	DISTRICT:	ROUTE:	PREPARED BY:	PREPARED FOR:	200 100	0 100 200	DESIGNED BY: M. RAMIREZ	DATE: 2-17-12	INTERSTATE 80	
— — — POTENTIAL IMPACT		80	2121 N. CALIFORNIA Bivd SUITE 475	SOLANO TRANSPORTATION AUTHORITY ONE HARBOR CENTER, SUITE 130			DRAWN BY	DATE	EXPRESS LANE PROJECT	D 47
EXISTING R/W		D POST MILE:				I. KUKANEGO	2-17-12		B – 17	
XX ROAD TO BE CLOSED/ABANDONED		Sol 11.2/29.3 WALNUT CREEK, CA 94596		SUISUN CITY, CA 94585	PROJECT No. 0412000332K	PROJECT EAI 04-4G080K	B. STEWART 2-17-12		ALTERNATIVE B	
				-		•			-	B-17 don





SOLANO TRANSPORTATION AUTHORITY ONE HARBOR CENTER, SUITE 130 SUISUN CITY, CA 94585

HDR 2121 N. CALIFORNIA BIVD SUITE 475 WALNUT CREEK, CA 94596

04

Sol 11.2/29.3

80

LEGEND:

XX

POTENTIAL IMPACT

ROAD TO BE CLOSED/ABANDONED

EXISTING R/W

B - 19

INTERSTATE 80

EXPRESS LANE PROJECT

ALTERNATIVE B

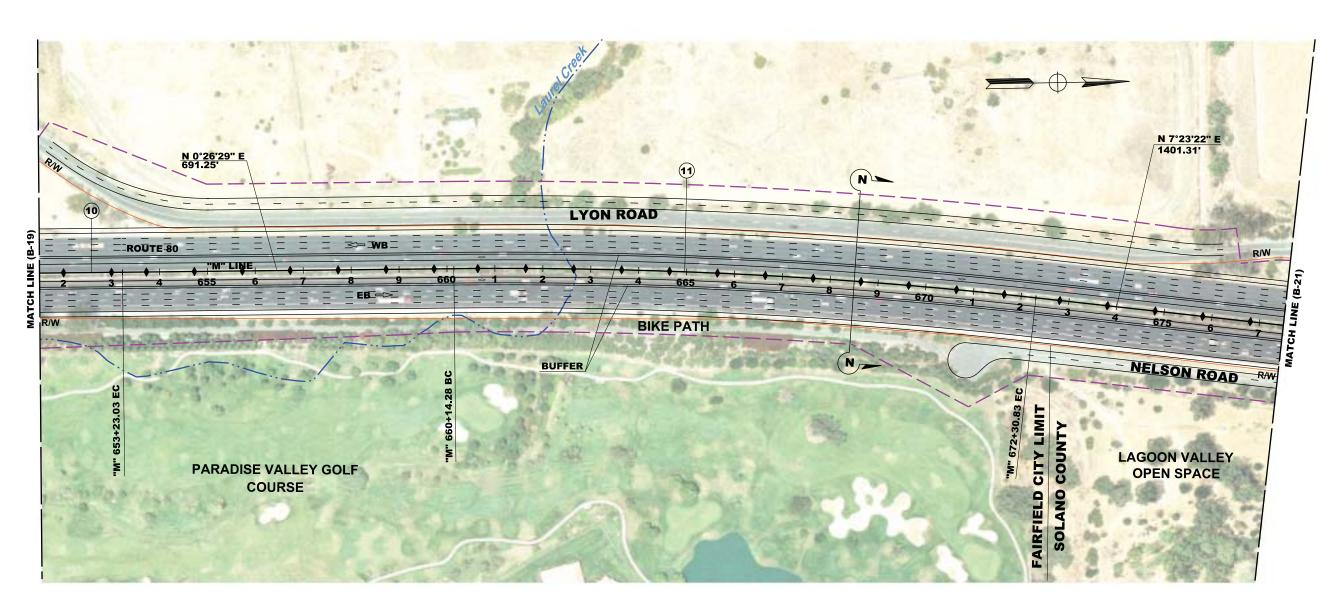
M. RAMIREZ 2-17-12

I. KUKANEGO 2-17-12

CHECKED BY:
B. STEWART 2-17-12

PROJECT EA: 04-4G080K

0412000332K

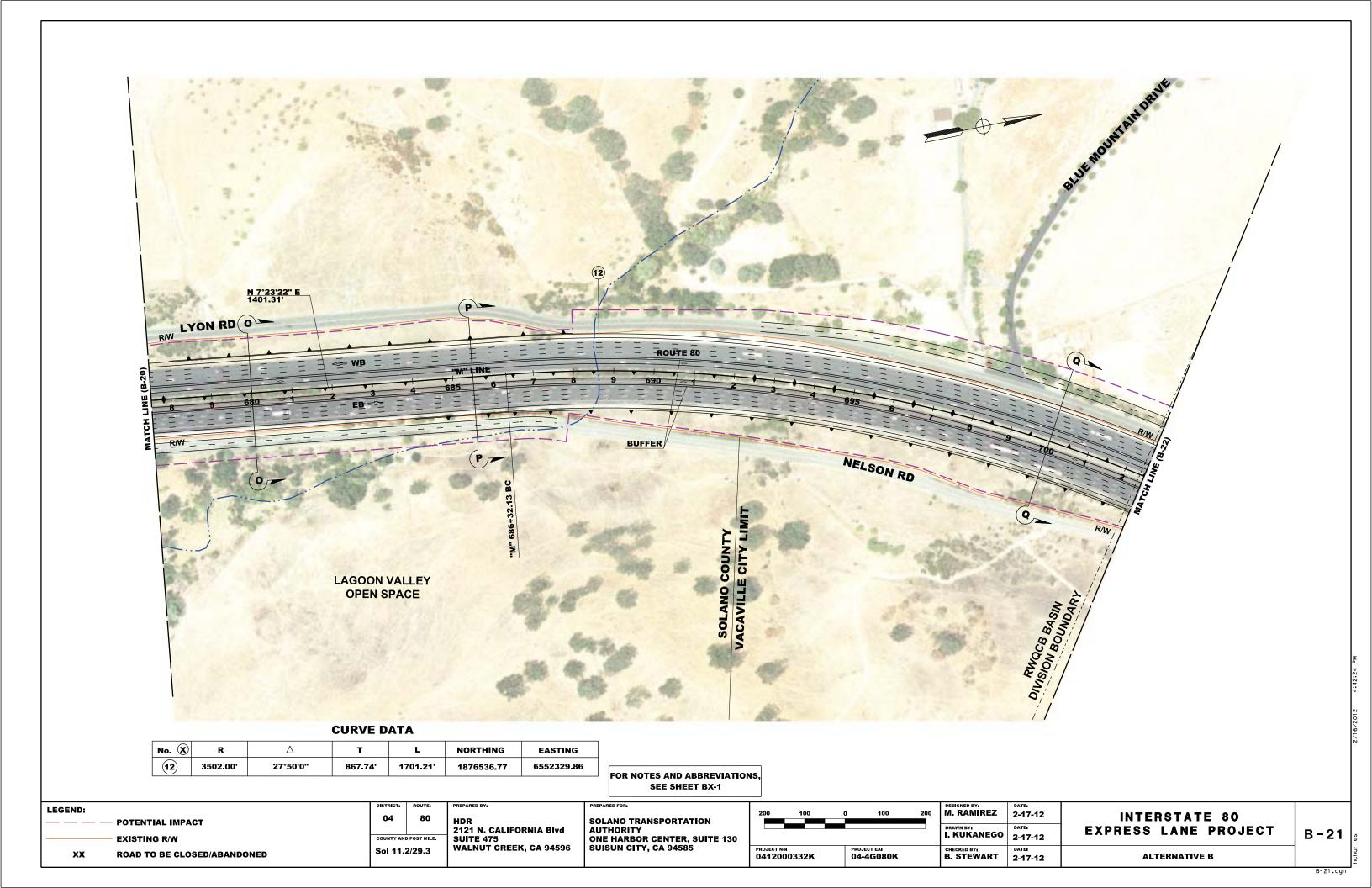


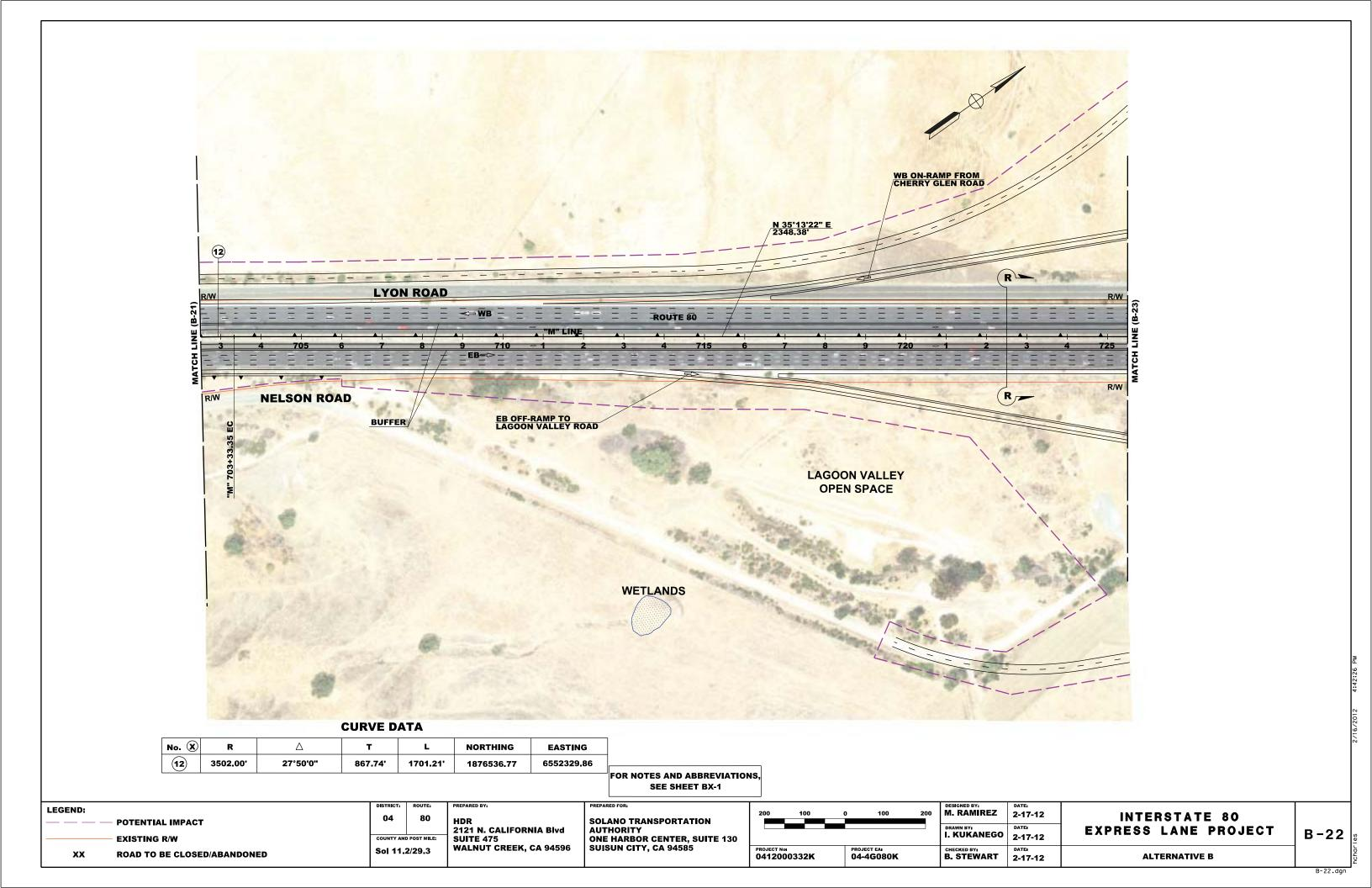
CURVE DATA

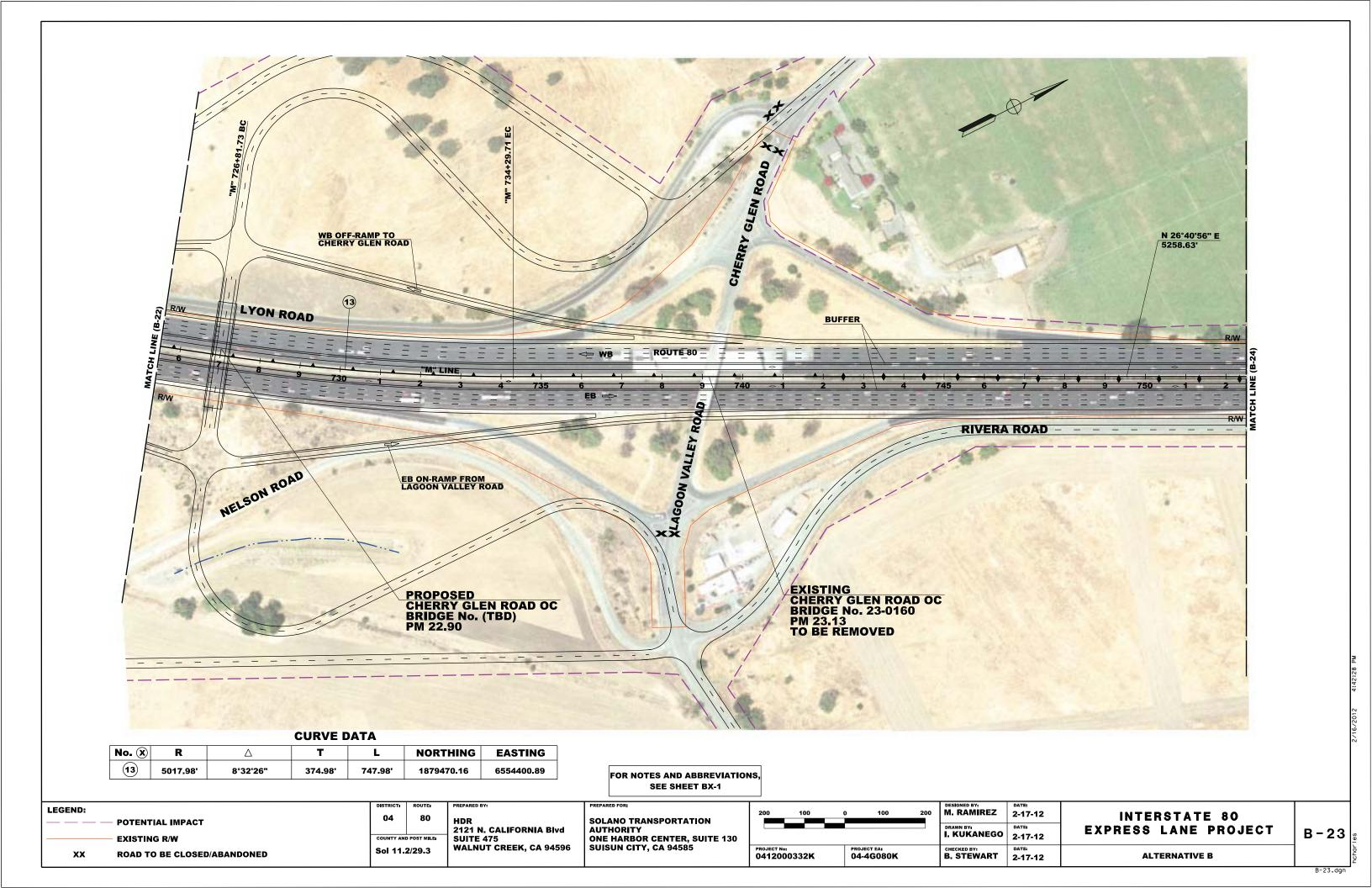
No. X	R	Δ	т	L	NORTHING	EASTING
10	69148.00'	0°33'27"	336.41'	672.83'	1872045.97	6551947.10
11	10032.00'	6°56'53"	609.02'	1216.55'	1873682.61	6551959.71

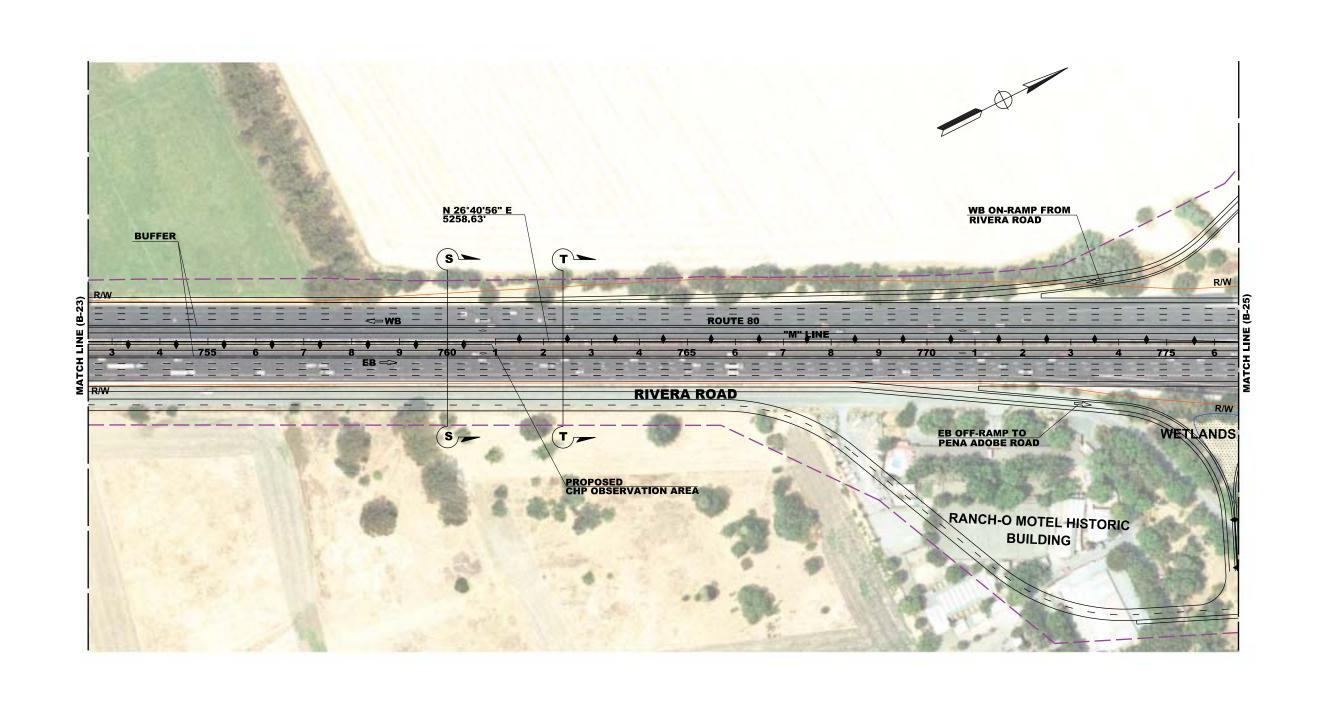
FOR NOTES AND ABBREVIATIONS, SEE SHEET BX-1

M. RAMIREZ 2-17-12 LEGEND: INTERSTATE 80 HDR 2121 N. CALIFORNIA BIVD SUITE 475 WALNUT CREEK, CA 94596 SOLANO TRANSPORTATION AUTHORITY ONE HARBOR CENTER, SUITE 130 SUISUN CITY, CA 94585 **POTENTIAL IMPACT EXPRESS LANE PROJECT** B-20 I. KUKANEGO 2-17-12 EXISTING R/W Sol 11.2/29.3 PROJECT EAI 04-4G080K CHECKED BYI
B. STEWART 2-17-12 0412000332K XX ROAD TO BE CLOSED/ABANDONED ALTERNATIVE B



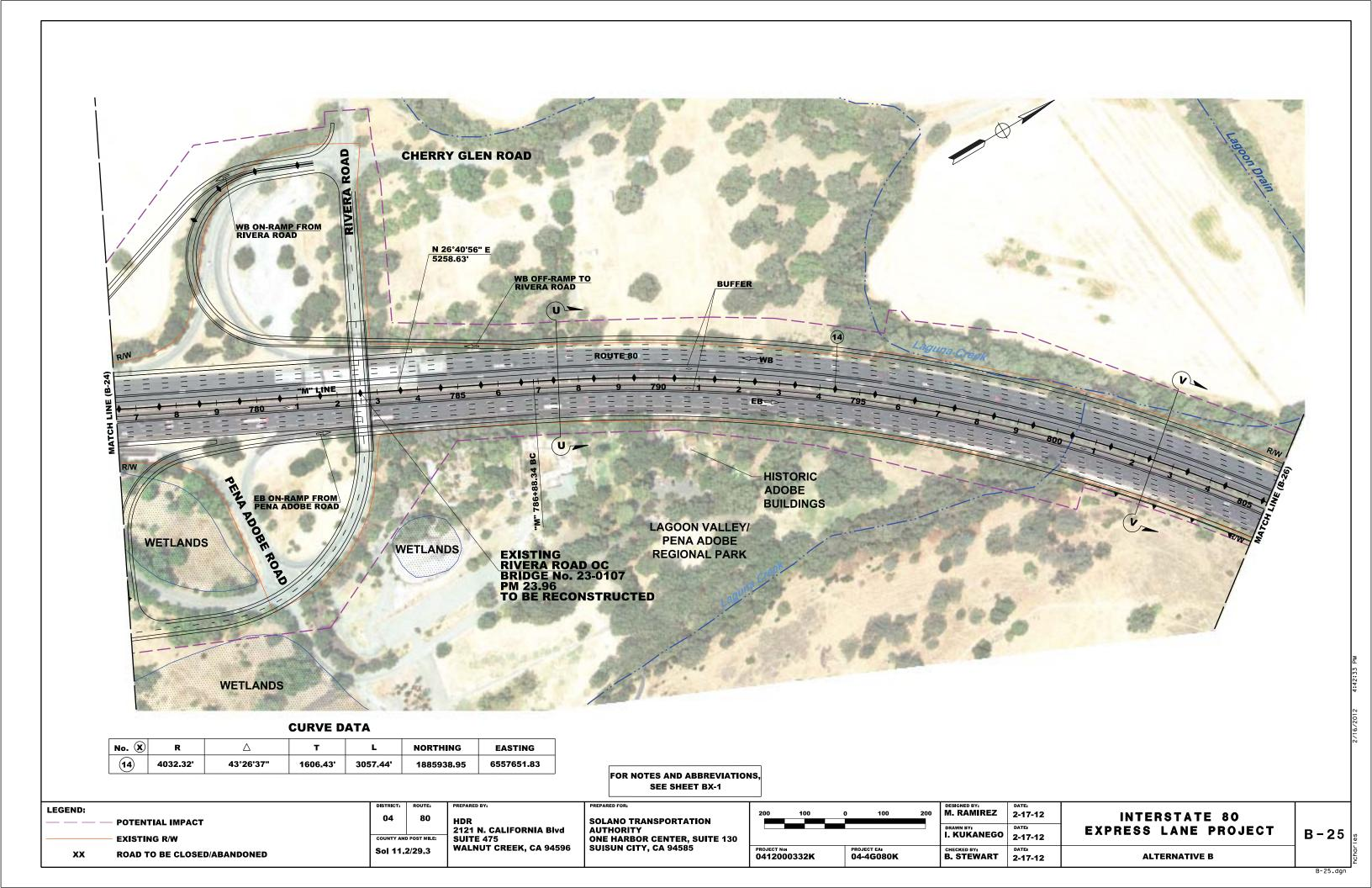


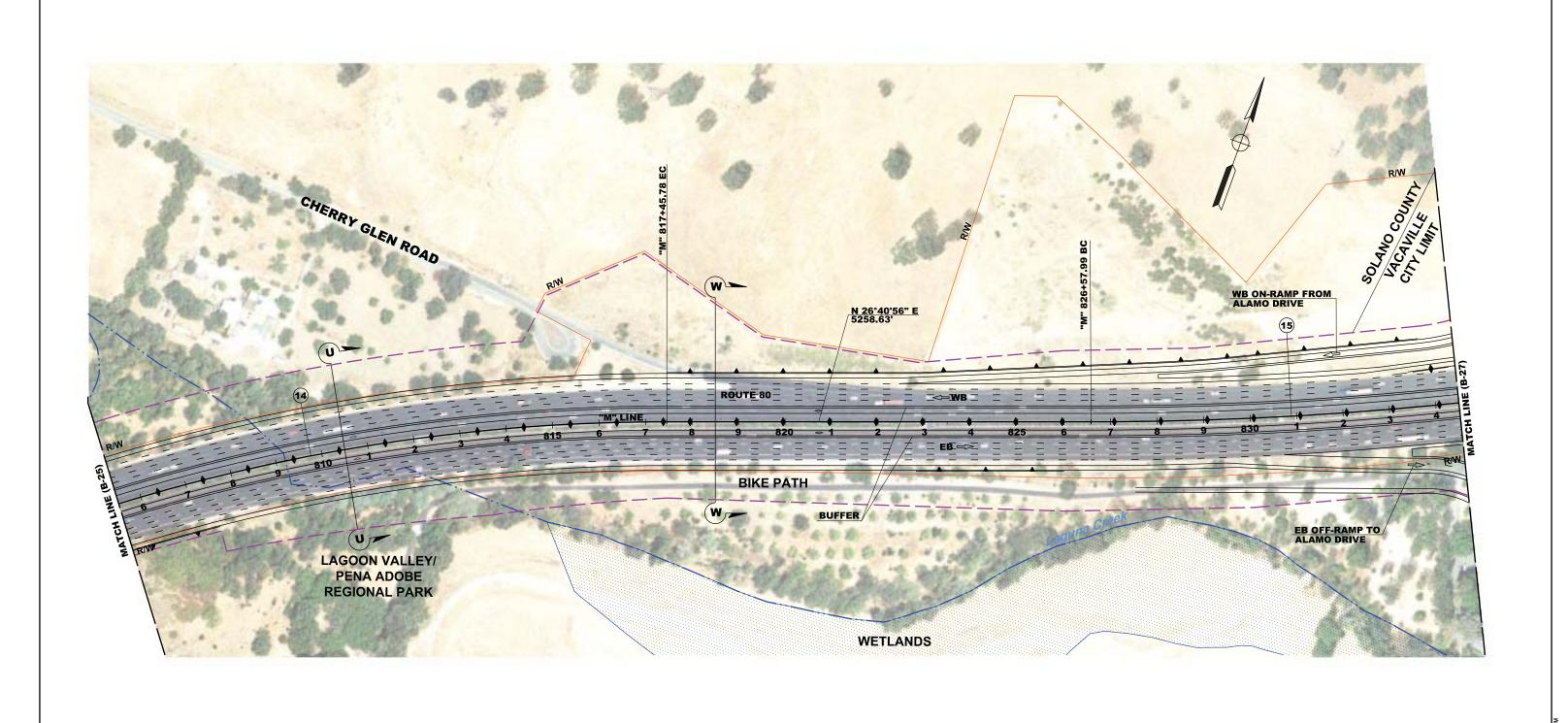




FOR NOTES AND ABBREVIATIONS, SEE SHEET BX-1

M. RAMIREZ 2-17-12 LEGEND: INTERSTATE 80 HDR 2121 N. CALIFORNIA BIVD SUITE 475 WALNUT CREEK, CA 94596 SOLANO TRANSPORTATION AUTHORITY ONE HARBOR CENTER, SUITE 130 SUISUN CITY, CA 94585 **POTENTIAL IMPACT EXPRESS LANE PROJECT** B-24 🔓 I. KUKANEGO 2-17-12 EXISTING R/W Sol 11.2/29.3 CHECKED BYI
B. STEWART 2-17-12 PROJECT EAI 04-4G080K 0412000332K XX ROAD TO BE CLOSED/ABANDONED ALTERNATIVE B





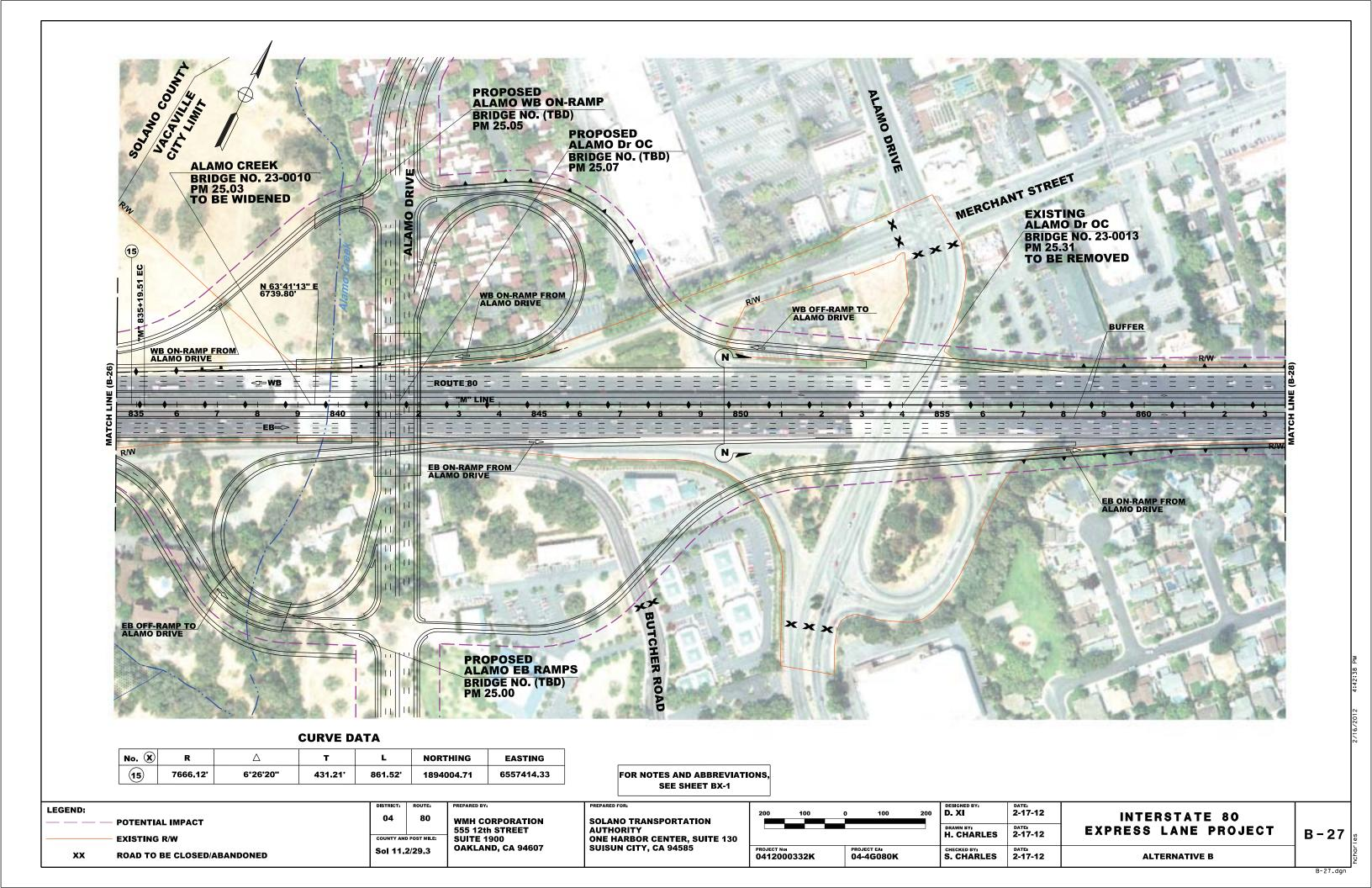
CURVE DATA

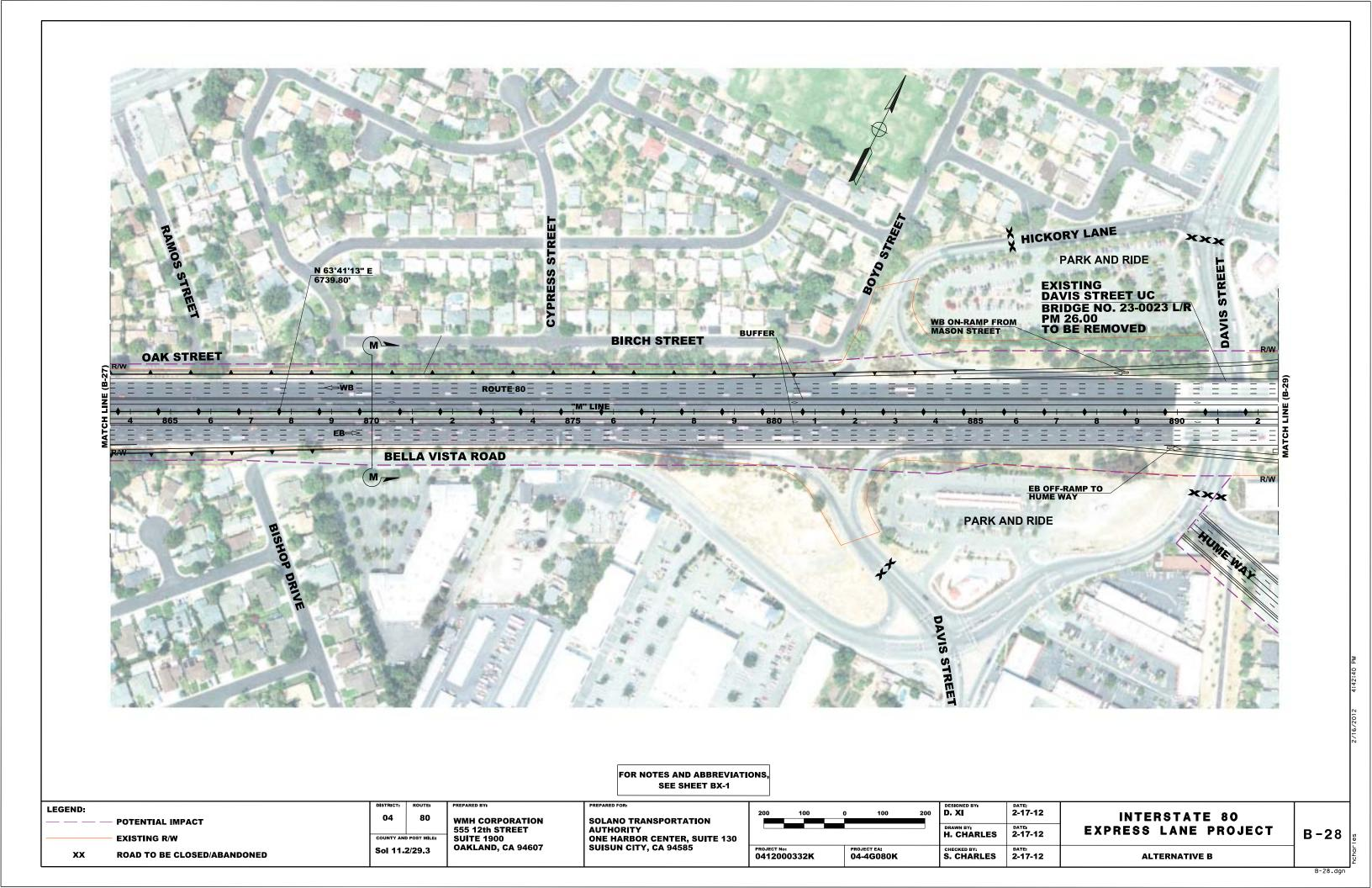
No. X	R	Δ	т	L	NORTHING	EASTING	
14	4032.32'	43°26'37"	1606.43'	3057.44'	1885938.95	6557651.83	
15	7666.12'	6°26'20"	431.21'	861.52'	1894004.71	6557414.33	

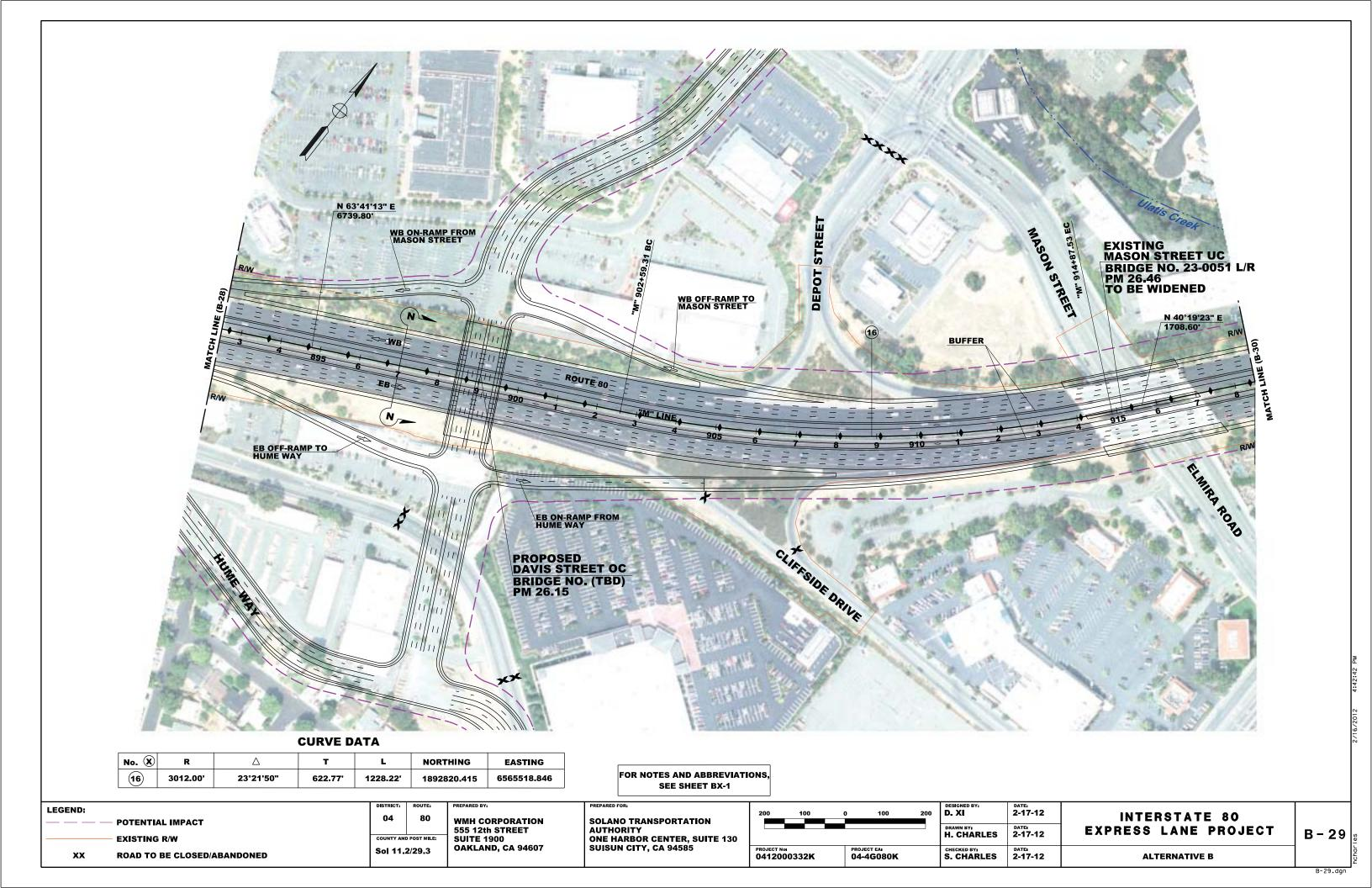
FOR NOTES AND ABBREVIATIONS, SEE SHEET BX-1

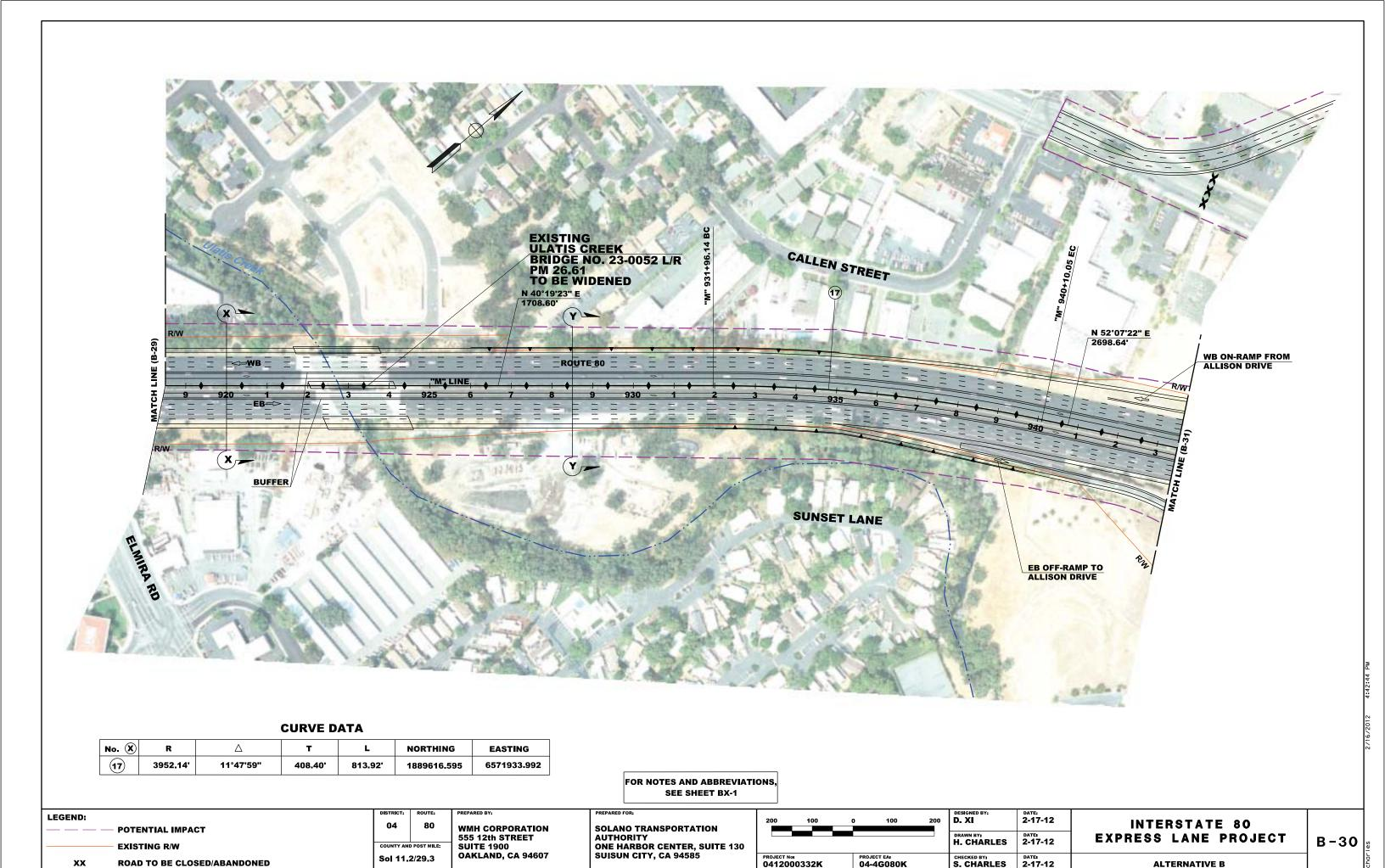
M. RAMIREZ DATE: 2-17-12 LEGEND: INTERSTATE 80 HDR 2121 N. CALIFORNIA BIVD SUITE 475 WALNUT CREEK, CA 94596 SOLANO TRANSPORTATION AUTHORITY ONE HARBOR CENTER, SUITE 130 SUISUN CITY, CA 94585 04 **POTENTIAL IMPACT EXPRESS LANE PROJECT** I. KUKANEGO 2-17-12 EXISTING R/W Sol 11.2/29.3 PROJECT EAI 04-4G080K CHECKED BYI
B. STEWART 2-17-12 PROJECT No. 0412000332K ROAD TO BE CLOSED/ABANDONED XX **ALTERNATIVE B**

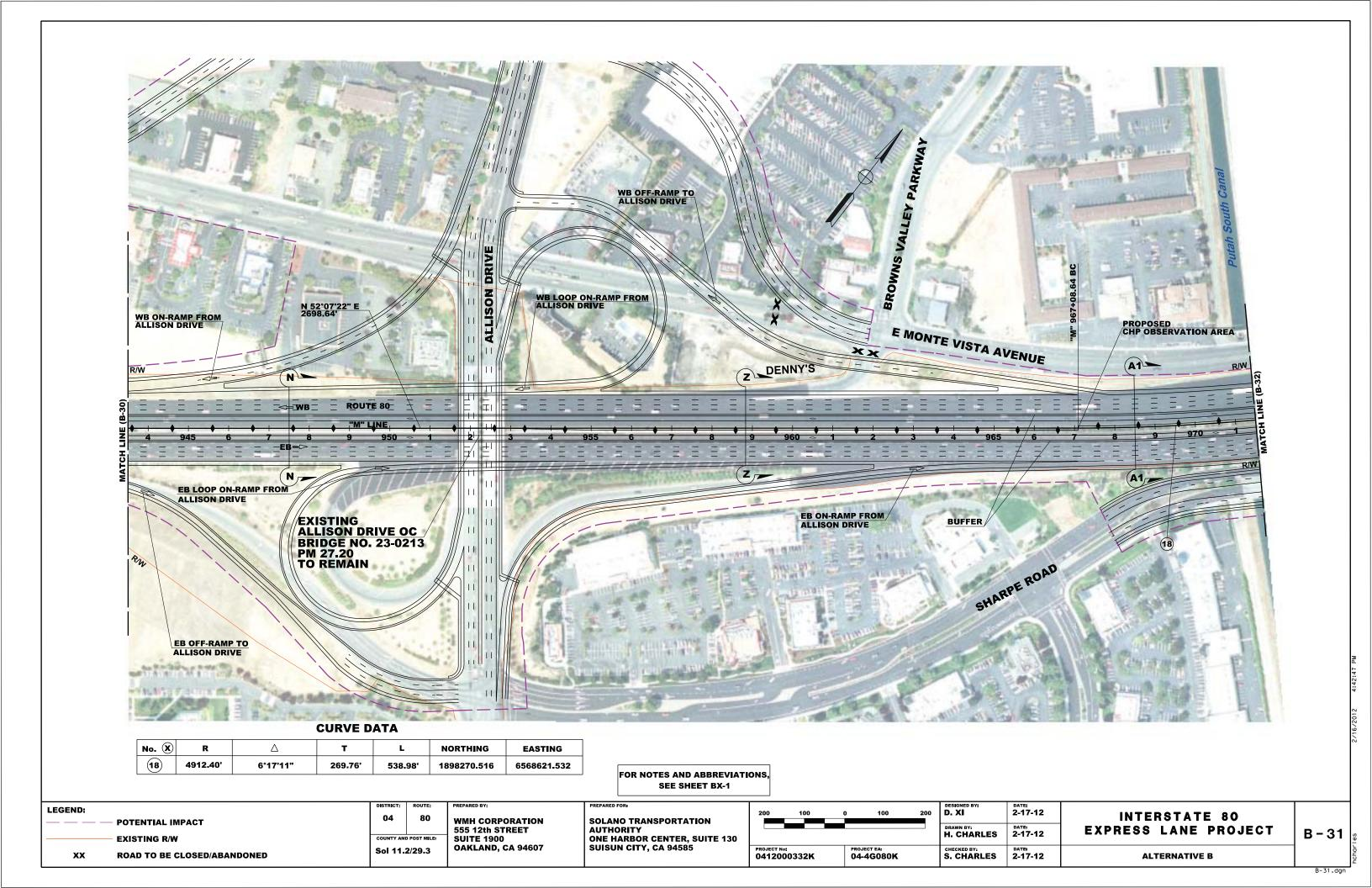
B-26

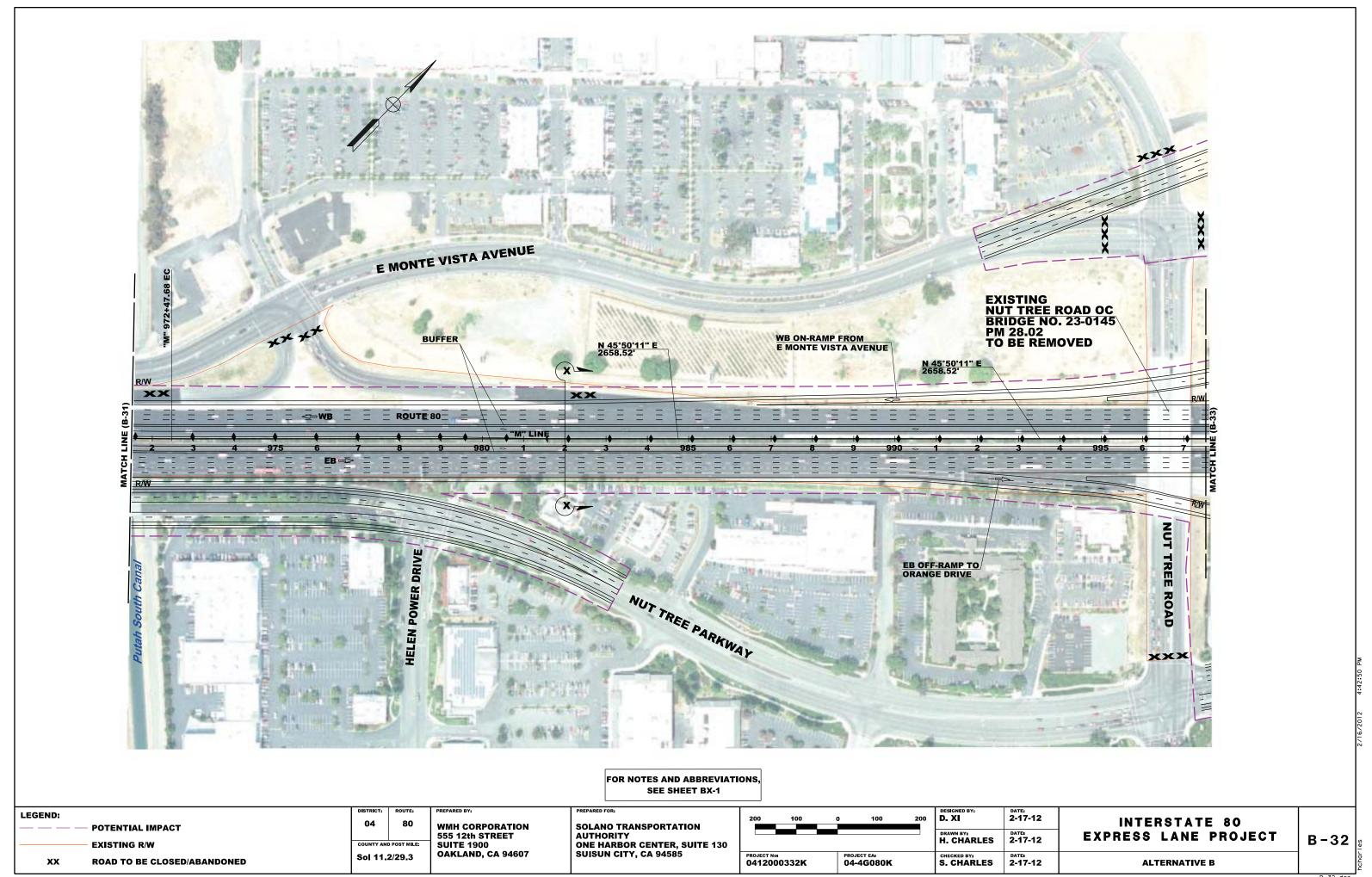


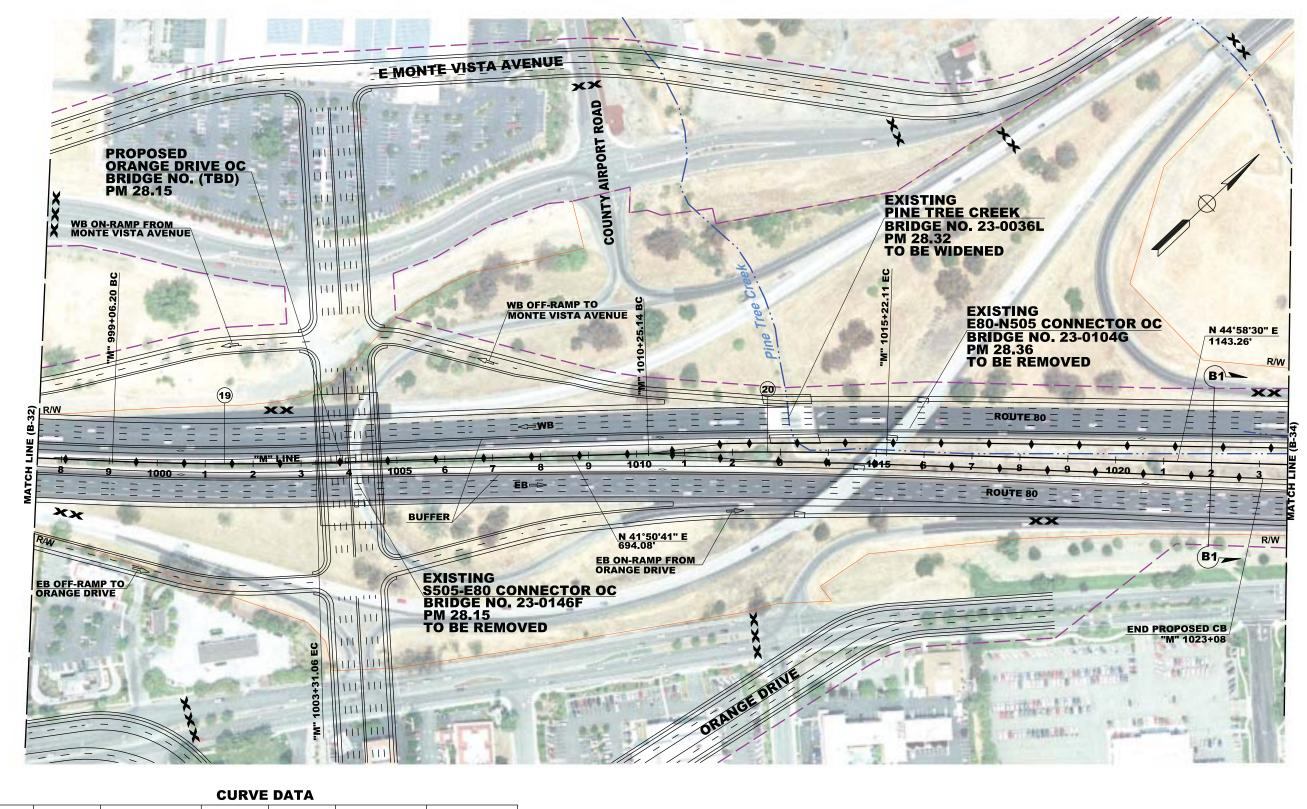








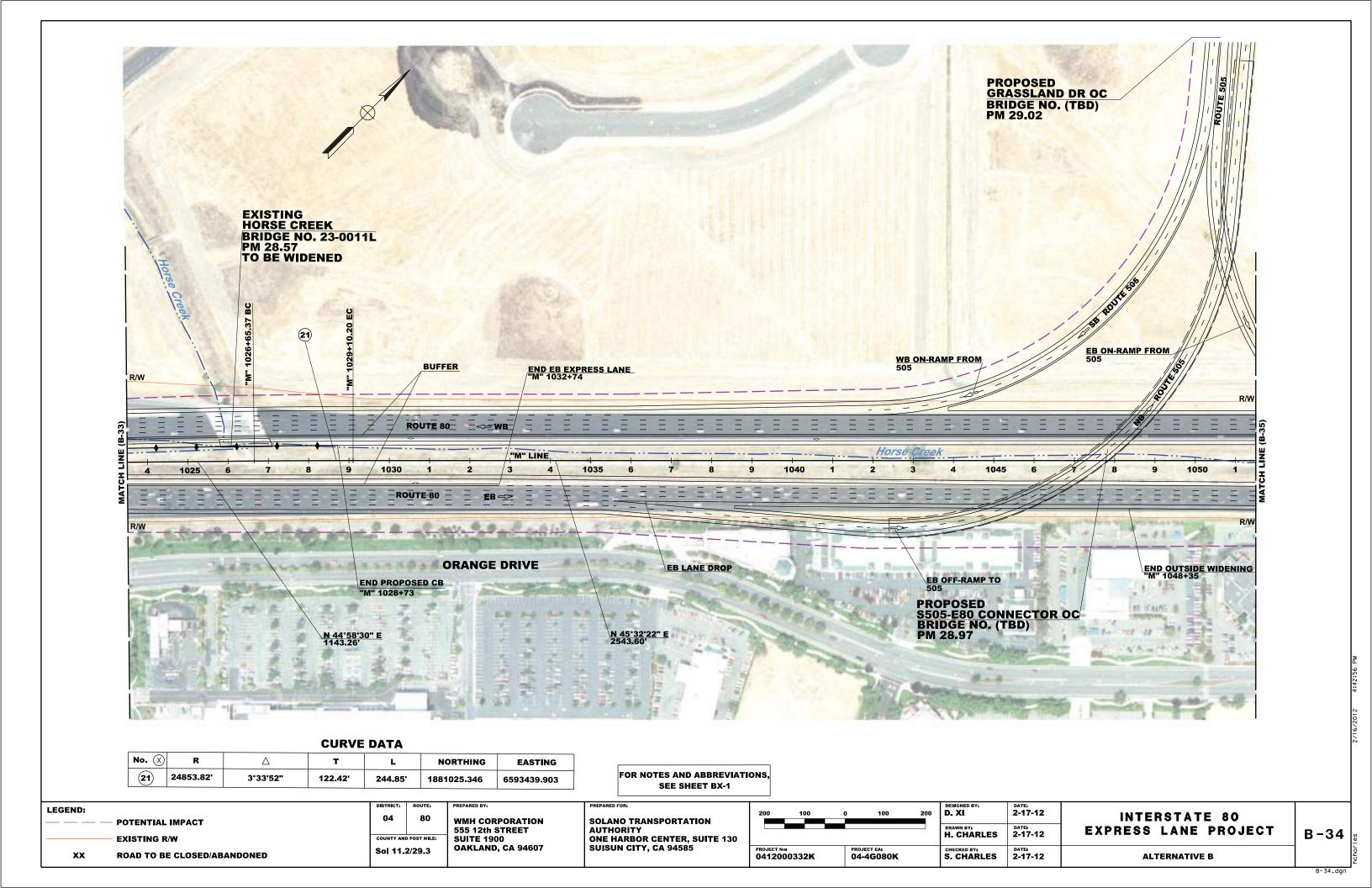


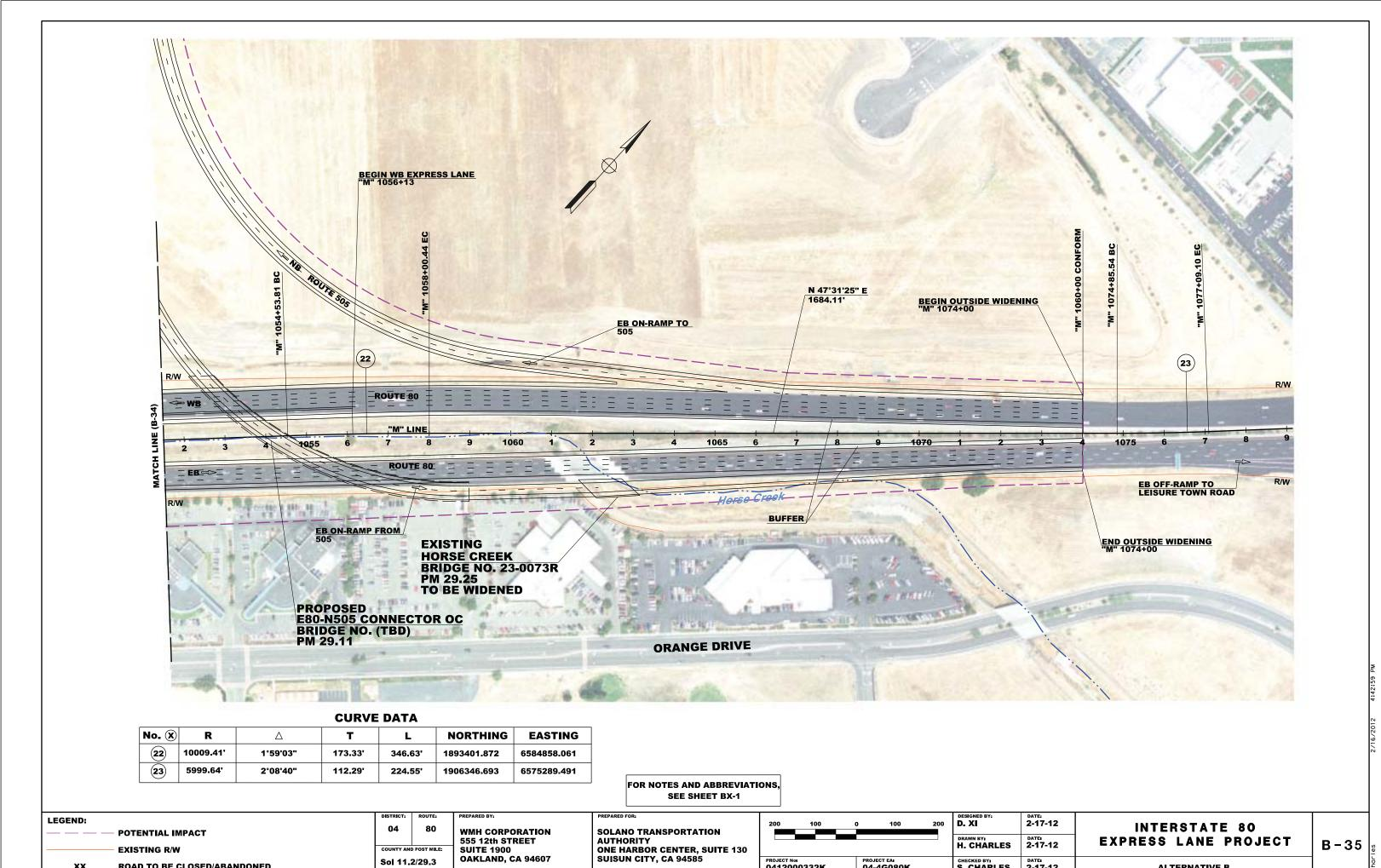


No. X	R	Δ	Т	L	NORTHING	EASTING	
19	6098.48'	3°59'30"	212.52'	424.87'	1900973.571	6569702.277	
(20)	9096.34'	3°07'49"	248.54'	496.97'	1891353.947	6581484.770	

FOR NOTES AND ABBREVIATIONS, SEE SHEET BX-1

LEGEND: 2-17-12 D. XI INTERSTATE 80 SOLANO TRANSPORTATION AUTHORITY ONE HARBOR CENTER, SUITE 130 SUISUN CITY, CA 94585 04 WMH CORPORATION 555 12th STREET **POTENTIAL IMPACT EXPRESS LANE PROJECT** 2-17-12 B-33H. CHARLES SUITE 1900 OAKLAND, CA 94607 EXISTING R/W Sol 11.2/29.3 S. CHARLES 0412000332K 04-4G080K 2-17-12 **ROAD TO BE CLOSED/ABANDONED ALTERNATIVE B**





PROJECT EAI 04-4G080K

0412000332K

S. CHARLES 2-17-12

Sol 11.2/29.3

ROAD TO BE CLOSED/ABANDONED

ALTERNATIVE B